# NDCRS ARCHITECTURAL SITE FORM

Field Code Thompson School	SITS# 32 BI 1/83
SITE IDENTIFICATION	
Map Quad Map Quad	_ Site Name Thompson School
LTL TWP 143 R 98 SEC	6 QQQ 8 QQ Q Q Q Q Q
SITE DATA	
Total # Architectural Features: 1	1
Fieldwork Date: 6122018	
Reconnaissance Survey Intensi	ve Survey
Project & Principal Investigator: Country Schoolhouse Project	
Report Title & Author(s):	
Contracting firm or Agency completing the form:	
Additional Information:	
SHSND USE  Area of Significance Ecozone	Verified Site CR Type
Recorded By Kathy Wilner	Date Recorded 1/15/2019
(First Name & Last Name)	(mm/dd/year)

## NDCRS ARCHITECTURAL SITE FORM PAGE 2—Feature Data

SITS# 32 BI
ture at the site.
Condition 6
Plan Shape 5
Style Other Style
N/A Architect/Builder
Stories 1
all that apply):
ement if other properties constitute a district
n occurred within a historic period; b)  tial relationships; c) compatible in context  ged eligibility
Date Recorded 1/15/2019 (mm/dd/year)

Instructions to complete a digital version of this form: (1) Download a copy; (2) Open the saved blank copy; (3) Fill out the form; (4) Use the Save As command to rename the form appropriately, and save; (5) **Print** and submit to SHSND.

# NDCRS ARCHITECTURAL SITE FORM PAGE 3—Feature Data

PAGE 3-	—Feature Data
Field Code Thompson School	SITS# 32 BI

#### Complete a Page 3 for each feature.

1. Feature Description, Integrity, Eligibility:

The feature is a newer one room prairie school, moved to its present location for storage and gathering place. The foundation is concrete blocks. The building is large, measuring 24 feet north to south and 53 feet east to west with a 10 foot by 8 foot entry/porch, half of which is the covered porch. The roof of this building is covered with asphalt shingles. There is no chimney. Soffits are closed.

The siding on this building is vertical fiber board. There are serveral vented glass block windows in the school, one at the east end of the north side, three on the east end, one at the west end, two larger windows on the south side and a small window in the entry. All glass is intact. There is one newer entry door at the northwest corner of the north side and another into the entry from the porch. The porch is a concrete slab at the southeast corner of the school. The entry floor is covered with tile, the walls and ceiling are sheetrock. The floor in the big room is covered with carpet. The walls are all sheet rock and the ceiling has ceiling tiles with flourescent lighting. A black board runs along the north wall of the west 2/3rd of the school. As you walk into the big room there is a coat room to your immediate right along the east wall. Beyond the coatroom there is an archway that leads into the other 1/2 of the east end and it looks like it was used for storage. There are tables and chairs along with other stored items leading me to believe this was used for gatherings. It is great space! Electricity is present with numerous ceiling lights.

Recorded By Kathy Wilner	Date Recorded 1/15/2019
(First Name & Last Name)	(mm/dd/year)

## NDCRS ARCHITECTURAL SITE FORM PAGE 4—SITE DESCRIPTION

Field Code Thompson School	SITS# 3	2 <sup>BI</sup>
Complete one Page 4 for the entire site.		
Owner's Contact Information:     Josephine Gregory     685 26th St WEst     Dickinson ND 58601		
3. Access (to rural areas): From Highway 85 north of Belfield turn east on 14th St SW SW, drive north 1 mile and turn right on 113th St SW. Drive your left (north side) and the school is located in the farm ya	about 1/2 mile to se	
4. Site Area (ft²):		
<ol> <li>Description of SETTING:         The school is sitting in an abandonded farm yard with buildi to the northwest and this farm is surrounded by pasture land     </li> </ol>	[1] A. M. Caller, "Advantage and property of the Total Control of the Control	west. There are trees
Recorded By Kathy Wilner	Date Recorded	1/15/2019
(First Name & Last Name)		(mm/dd/vear)

(mm/dd/year)

# NDCRS ARCHITECTURAL SITE FORM PAGE 5—SITE DESCRIPTION

Field Code Thompson School	SITS# 32 BI
6. Summary of ALL Site Features & Evaluat	tion of Significance:
7. References/Comments: Kathy Wilner 366 43rd Ave SE Bowdon ND 58418	
Recorded B. Kathy Wilner	1/15/2019

(First Name & Last Name)



East Side


**Thompson School** 


6/12/2018

Kathy Wilner

BI








South Side

Thompson School 6/12/2018

Kathy Wilner

ВІ

## North Side



bing maps


Notes

Thompson School

6/12/2018

Kathy Wilner

BI



Feature bing

© 2018 Microsoft Corporation © 2018 HERE

