NDCRS ARCHITECTURAL FORM PAGE 1

	A
Field Code Thrum School #4	
Map Quad Kramer	Site Name Thrum School #4
Map Quad	Site Name
	$ \begin{array}{c} QQQ & \\ QQQ & \\ QQQ & \\ QQQ & \\ of the QQ & \\ of the QU & \\ of t$
	7 - CM/1/
City:	7 = SW¼ 8 = NW¼
Street Number:	
Street Name:1st Ave NW	
Urban Legal Description:	
Total Number of Architectural Features:	1
Fieldwork Date:6/19/2020	
Reconnaissance Survey	Intensive Survey
Project & Principal Investigator: Country School House Project Kathy Wilner 366 43rd Ave SE Bowdon ND 58418	
Contracting Firm or Agency Completing the I	Form:
Additional Information:	
SHSND USE Component <u>2</u> Study Unit <u>20</u> Component <u> </u>) Verified Site CR Type2
Recorded By: Kathy Wiln	Date Recorded: 6/25/2020

Form instructions: (1) Download; (2) Save A Copy; (3) Submit a paper copy of the form to the SHSND and upload the PDF version of the form and corresponding GIS shapefiles to the ND SHPO-run FTP site.

NDCRS ARCHITECTURAL FORM PAGE 2 – Feature Data

Field Code Thrum School #4	SITS# 32	BU	
Complete one Page 2 for each architectural feature at the site.			
Architectural Feature #1			
Construction Date			
Feature Date <u>1900-1915</u>			
Structural System <u>Wood Frame</u>			
Original Owner's Ethnicity			
Feature Type <u>9 - School; Church school</u>			
Context Education			
Primary Exterior Wood, Horizontal Siding			
Secondary Exterior			
Condition <u>Good</u>			
Plan Shape <u>Rectangular</u>			
StyleOther Style			
Architect/Builder			
Foundation Concrete blocks Stories	1		
Roof/CorniceGable, half hip entry			
Window4 over 4, some glass, two over two			
Dating Method(s)Estimate			
Miscellaneous Information			
Feature Preservation Recommendation(s) (Check all that apply):	1		
Individual nomination			
Contributes to a potential district			
No nomination potential			
Will not contribute to a district			
Potential district—feature would be a contributing element if of	other proper	ties constitute a distri	ict
Thematic nomination potential			
Component of a historic site or landscape			
Moved (specify all applicable choices)—a) relocation occurre site, orientation, landscape, and spatial relationships; c) comp relocation has damaged eligibility			
Historical associations require further investigation			

6/25/2020

NDCRS ARCHITECTURAL FORM PAGE 3 – Feature Data

Field Code Thrum School #4

SITS# 32 BU

Complete one Page 3 for each architectural feature at the site.

1. Feature Description, Integrity, Eligibility:

The feature is a one room prairie school moved to a farm site and placed on concrete blocks. The gable roof is covered with asphalt shingles on the north slope and wood shakes on the south slope. The half hip roof of the entry is nearly bare of wood shakes right down to the roof boards. There is a tired red brick chimney at the peak of the roof near the west end. Cement has been used to do some patching. There is metal capping and finials on roof peak and ridges. The soffits are open.

A rake board begins the siding under the peaks of the main body of the school and under the overhang on the entry to continue with 6 inch wood lap and 6 inch corner trim. Some of the horizontal boards are falling off the school. There are three, four over four double hung windows, with remnants of window shades, on the south side with some glass, there are two more of the same windows on the north side. Most of them are covered. There is a sliding door that was installed at the west end of the north wall to give access for storage/shop. The entry has two windows, two over two, double hung on either side of the entry door on the east. There is a broken 4 panel door for access into the entry. The entry is full of broken lumber and other items. It looks like the ceiling fell into the entry shed. The walls of the entry have been stripped to the studs. The entry itself is separating from the main school room. The floor of the main room of the school is hard wood. The walls and ceiling are partially covered with wallboard, some is broken and is falling away. The walls and sloped ceiling are painted yellow with wainscot painted teal blue. There is one blackboard on the north half of the west wall with some framing for another at the south half of the west wall. The wall on the south side to either side of the west most window had blackboards. One of the spaces between two windows has a chalk tray with no slate above it. Wiring and an electrical outlet on the north wall would suggest the presence of electricity at some point.

2. Owner's Contact Information: Ron Johnson Et Al 633 Kersten St Bottineau ND 58318

Recorded By: __

Kathy Wilner

Date Recorded: 6/25/2020

Form instructions: (1) Download; (2) Save A Copy; (3) Submit a paper copy of the form to the SHSND and upload the PDF version of the form and corresponding GIS shapefiles to the ND SHPO-run FTP site.

NDCRS ARCHITECTURAL FORM PAGE 4 – Site Description

Field Code Thrum School #4

SITS# 32 _BU _____

3. Site Area (ft2):

4. Description of Access and Site Setting:

This school is located northwest of Kramer ND. Drive north 4 miles on Highway 14. Look for 92nd Ave NW, turn left (west) and drive 1 mile to 1st Ave NW. Again, turn left (south) and drive into the farm site about 1/4 miles south. It is a prairie road. There is a farm to the northwest, old farm buildings and trees to the north and farm fields all directions.

5. Summary of ALL Site Features and Evaluation of Significance:


6. References/Comments: Information and photos submitted by Lorie Arden Yocum.

Recorded By:

Kathy Wilner

Date Recorded: 6/25/2020

Form instructions: (1) Download; (2) Save A Copy; (3) Submit a paper copy of the form to the SHSND and upload the PDF version of the form and corresponding GIS shapefiles to the ND SHPO-run FTP site.



East Side




North Side




South Side

Thrum School #4



West Side



Imagery ©2020 Google, Imagery ©2020 CNES / Airbus, Maxar Technologies, USDA 500 ft Farm Service Agency, Map data ©2020 Feature