### NDCRS ARCHITECTURAL SITE FORM

Field Code Sheyenne Dist #14 School	SITS# 32 CS 5	323
SITE IDENTIFICATION  Map Quad Georgetown Site Name She	yenne Dist #14 School	
Map Quad Site Name		
LTLTWP TWP R       SEC	QQ	Q5 Q Q
NAD 1983, UTM 5210720 N ZONE 14N NAD 1983, UTM 664302 E		Subsection: 1 = N½
City: Argusville		2 = E½ 3 = S½
Street Number: 2640		4 = W½ 5 = NE¼
Street Name: 173rd Ave SE		6 = SE¼ 7 = SW¼
Urban Legal Description:		8 = NW1/4
SITE DATA		
Total # Architectural Features: 1		
Fieldwork Date:		
Reconnaissance Survey Intensive Survey		
Project & Principal Investigator:		
Report Title & Author(s):		
Contracting firm or Agency completing the form:		
Additional Information:		
SHSND USE  Area of Significance Ecozone Verified  Area of Significance Ecozone Ecozone	Site ⊥ CR Typ	e <u>2</u>
Recorded By Kathy Wilner	Date Recorded 7/4/2	019
(First Name & Last Name)		(mm/dd/year)

## NDCRS ARCHITECTURAL SITE FORM PAGE 2—Feature Data

Field Code Sheyenne Dist #14 Se	chool	SITS# 32 CS	]
Complete one Page 2 for each	architectural feature at t	he site.	
Architectural Feature #	-		
Construction Date	Feature Type 9	Condition 6	
Feature Date 2	Context 7	Plan Shape 5	
Structural System 25	Primary Exterior 18	Style Other Style	
Original Owner's Ethnicity———	Secondary Exterior N/A	Architect/Builder	
Other Information:			-
Foundation Concrete blocks and rocks		Stories 1	
Roof/Cornice Gable with half hip entry			
Two fixed pane east side, other Window	windows are replacements		
Dating Method(s): Estimate	>		
Feature Preservation Recommend	lation(s) (Check all that ap	ply):	
Individual nomination			
Contributes to a potential distric	t		
No nomination potential			
Will not contribute to a district			
Potential district—feature would be a contributing element if other properties constitute a district			
Thematic nomination potential			
Component of a historic site or landscape			
Moved (specify all applicable choices)—a) relocation occurred within a historic period; b) recreates original site, orientation, landscape, & spatial relationships; c) compatible in contextwith neighboring structures; d) relocation has damaged eligibility			
Historical associations require further investigation			
Recorded By Kathy Wilner	Date	Recorded 7/4/20	19
(First Name & Last Name)			mm/dd/year)

Instructions to complete a digital version of this form: (1) Download a copy; (2) Open the saved blank copy; (3) Fill out the form; (4) Use the Save As command to rename the form appropriately, and save; (5) **Print** and submit to SHSND.

### NDCRS ARCHITECTURAL SITE FORM PAGE 3—Feature Data

Field Code Sheyenne Dist #14 School	SITS# 32	CS

#### Complete a Page 3 for each feature.

#### 1. Feature Description, Integrity, Eligibility:

The feature is a one room prairie school sitting on a foundation of a mixture of concrete blocks and rocks. The gable roof of the main part of the building and the half hip roof of the entry are covered with asphalt shingles and the only thing on the roof is a small vent pipe. The chimney is gone. The soffits are closed.

The siding was replaced with vinyl. There are two windows either side of the entry that have 4 panes and are fixed. On the south side there are two newer, miltipane windows with intact glass. There is also an opening that may have been used as a doorway, now covered with vinyl. One more small, double hung window is on the west wall. The entry has a newer entry door. The floor is tiled, likely over tongue and groove hardwood. The walls are lathe and plaster with some sheet rock used for room dividers. The school was converted to a house to be used when the original owners were in the process of buildling a new home at the farm site. There are no blackboards or wainscot. Old globe lights hand in the building, indicating electricity.

Church was held at the school until 1887 when Osterdale Lutheran Church was built.

Recorded By Kathy Wilner	Date Recorded 7/4/2019
(First Name & Last Name)	(mm/dd/year)

# NDCRS ARCHITECTURAL SITE FORM PAGE 4—SITE DESCRIPTION

Field Code Sheyenne Dist #14 School	SITS# 32 <sup>CS</sup>
Complete one Page 4 for the entire site.	
2. Owner's Contact Information: Reise & Katie Stenberg 2640 173rd Ave SE Argusville ND 58005	
<ol> <li>Access (to rural areas):         At Harwood on Highway 81 go east on Cass County road 22         Turn left and go north on Cass County 31 or 173rd Ave SE a         farm yard on your left.</li> </ol>	• • • • • • • • • • • • • • • • • • • •
4. Site Area (ft²):	
<ol> <li>Description of SETTING:         The school sits in a farm yard just south of the Sheyenne Riv farm fields beyond the trees. There is a house to the south expression.     </li> </ol>	
Recorded By Kathy Wilner (First Name & Last Name)	Date Recorded 7/4/2019 (mm/dd/year)

(mm/dd/year)

### NDCRS ARCHITECTURAL SITE FORM PAGE 5—SITE DESCRIPTION

PAGE 5—SITE DESCRIPTION		
Field Code Sheyenne Dist #14 School	SITS# 3	CS
6. Summary of ALL Site Features & Evaluation of S	Significance:	
		V
9		
7. References/Comments: Kathy Wilner 366 43rd Ave SE		
Bowdon ND 58418		
Submitted Photos		
Recorded By Kathy Wilner	Date Recorded	7/4/2019

(First Name & Last Name)



**South Side** 


Sheyenne District #14 School


5/16/2019

Kathy Wilner

CS

East Side





West Side


Sheyenne District #14 School

5/16/2019

Kathy Wilner

CS







Imagery ©2019 Google, Map data ©2019 200 ft