181

NDCRS ARCHITECTURAL SITE FORM PAGE 1

SITE IDENTIFICATION		3113# 32	101
Field Code German Township School			
Map Quad Merricourt NW Map Quad	Site Name		
LTL TWP R SE LTL TWP R SE	C 23 QQQ 7 C QQQ QQQ QQQ	QQ	Q Q Q
UTM N UTM E	ZONE NAD 1927	NAD 1983	
City: Forbes			2 = E½ 3 = S½
Street Number:			4 = W½ 5 = NE¼
Street Name: 70th Ave SE			6 = SE¼ 7 = SW¼
Urban Legal Description:			8 = NW1/4
SITE DATA			
Total # Architectural Features: 1			
Fieldwork Date: 11/4/2014			
Reconnaissance Survey <u>✓</u> Inte	ensive Survey		
Project Title & Supervisor: Country Schoolhouse Project			
Report Title & Author(s):			
Additional Information:			·
SHSND USE Area of Significance Ecozone 18 Area of Significance Ecozone	Verified Site	CR Type	2
Recorded By Kathy Wi (First Name & Last Name)	Iner Date R		2/26/2015 (mm/dd/year)
(First Maine of Last Maine)			(minum Angel)

Instructions to complete a digital version of this form: (1) Download a copy to your hard drive; (2) Open the saved blank copy; (3) Fill out the form; (4) Use the Save As command to rename the form appropriately and save; (5) Print and submit to SHSND.

NDCRS ARCHITECTURAL SITE FORM PAGE 2—Feature Data

Field Code German Towns	snip School	SITS# 32.	DI
Complete one Page 2 <u>for each architectural feature</u> at the site.			
Architectural Feature # _	1		
Construction Date	Feature Type9	Condition 5	
Feature Date 3	Context 7	Plan Shape	5
Structural System 25	Primary Exterior 28 5	Style Other S	Style
Original Owner's Ethnicity	Secondary Exterior	_ Architect/Bu	ilder
Other Information:			
Foundation Concrete		Stories1	
Roof/Cornice_Gable			
Window Double hung			
	commendation(s) (Check all that	anniu).	
		. арріу <i>).</i>	
Individual nomination			
Contributes to a pote			
No nomination potential			
Will not contribute to	a district		
Potential district—fea	ature would be a contributing element i	f other properties of	constitute a district
Thematic nomination	potential		
Component of a histo	oric site or landscape		
recreates original site	oplicable choices)—a) relocation occur e, orientation, landscape, & spatial rela ctures; d) relocation has damaged elig	itionships; c) comp	
Historical association	ns require further investigation		
Recorded By		ate Recorded_	2/26/2015
(First Name & I	Last Name)		(mm/dd/year)

Instructions to complete a digital version of this form: (1) Download a copy to your hard drive; (2) Open the saved blank copy; (3) Fill out the form; (4) Use the Save As command to rename the form appropriately and save; (5) Print and submit to SHSND.

NDCRS ARCHITECTURAL SITE FORM PAGE 3—Feature Data

Field Code German Township School	SITS# 32 DI
-----------------------------------	-------------

Complete a Page 3 for each feature.

1. Feature Description, Integrity, Eligibility:

This features is a simple, wood framed one room prairie school on a concrete foundation. The roof is covered with wood shakes, most of them still hanging on. There is a yellow brick chimney near the north end of the peaked roof. Metal capping runs along the peak with ball finials at either end. The overhang has open soffits.

Under the eaves at the peaked ends is a wide header with 8 inch wide composite lap siding with metal corner trim. A concrete step leads to the entry. The door is old wood with a covered transom above it. There are three windows on the east, two are replaced, newer double hung windows. Three windows on the west are 2 pane, double hung. Some have glass missing and others are covered. The interior walls of the main body of the school are mostly paneled with areas of wainscot and other areas where it obviously was removed. The ceiling is pressed board. The floor is hardwood tongue and groove. No evidence of a blackboard. There is an old oil burning stove inside the school. A small entry is just inside the entry with a second door straight in. A light fixture above the door and others inside along with the wires running up the south wall give evidence of electricity.

Recorded By	Kathy Wilner	Date Recorded	2/26/2015
	(First Name & Last Name)		(mm/dd/year)

NDCRS ARCHITECTURAL SITE FORM PAGE 4—SITE DESCRIPTION

Field Code German Township School	SITS# 32_	DI
Complete one Page 4 for the entire site.		
2. Owner's Contact Information:		
Marion Martin		
Forbes ND 58439		
3. Access (to rural areas):		
Drive south of Kulm, on Highway 56, about 11 miles to 88th 5 Turn left onto 70th Ave SE and the school will be about 1/2 m		
4. Site Area (ft²):		
5. Description of SETTING :		
The land around this school is rolling hills with water to the eadirections. There are storage bins in the yard to the east of the	•	all other
Recorded By Kathy Wilner (First Name & Last Name)	Date Recorded	2/26/2015 (mm/dd/year)

NDCRS ARCHITECTURAL SITE FORM PAGE 5—SITE DESCRIPTION

Field Code German Towns	ship School	SITS# 32_	DI
6. Summary of ALL Site Features & Evaluation of Significance:			
7. References/Comments:			
Kathy Wilner 366 43rd Ave SE			
Bowdon ND 58418			
Recorded By(First Name &	Kathy Wilner	Date Recorded	2/26/2015 (mm/dd/year)
(riist name &	Last Natile)		(mm/uu/year)

Instructions to complete a digital version of this form: (1) Download a copy to your hard drive; (2) Open the saved blank copy; (3) Fill out the form; (4) Use the Save As command to rename the form appropriately and save; (5) Print and submit to SHSND.



East Side


German Township School

11/4/2014

Kathy Wilner

DI




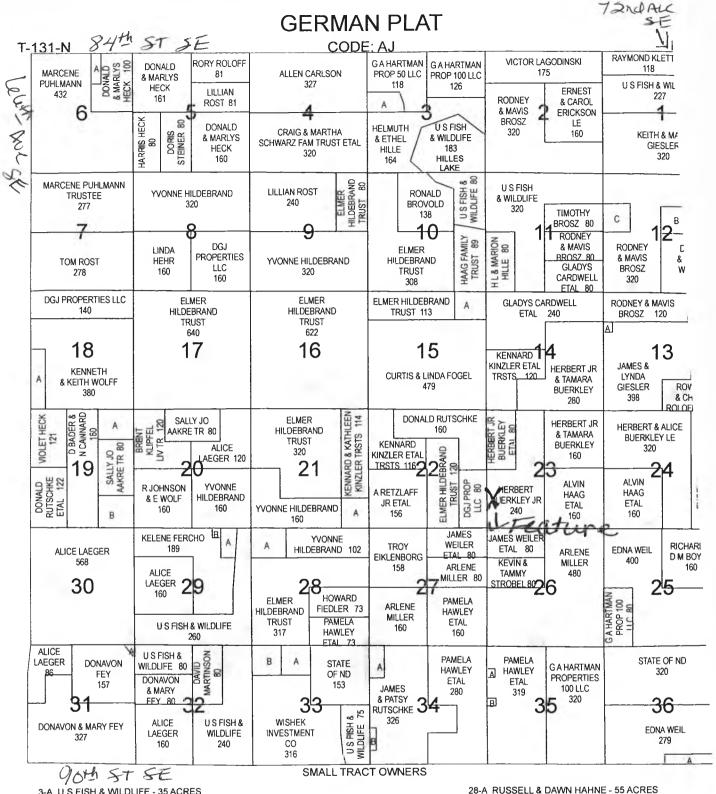


South Side

German Township School 11/3/2014 Kathy Wilner DI

West Side





3-A US FISH & WILDLIFE - 35 ACRES

6-A DONALD HECK - 20 ACRES

12-A GLADYS CARDWELL ETAL - 40 ACRES

12-B GLADYS CARDWELL ETAL - 40 ACRES

12-C KEITH & MARY GIESLER - 40 ACRES

13-A HOFFNUNGSFELD GEMEINDE CEMETERY - 2 ACRES

15-A GLADYS CARDWELL ETAL - 40 ACRES

18-A VIOLET HECK - 40 ACRES

19-A BRENT KLIPFEL LIVING TRUST - 40 ACRES

19-B DONALD & JANAAN RUTSCHKE - 40 ACRES 21-A ELMER HILDEBRAND TRUST - 39 ACRES

29-A DONAVON & MARY FEY - 29 ACRES

29-B 7TH DAY ADVENTIST CHURCH - 2 ACRES

31-A USFISH & WILDLIFE - 3 ACRES

33-A JAMES & LINDA MCDOWALL - 40 ACRES

33-B U S FISH & WILDLIFE - 40 ACRES

34-A US FISH & WILDLIFE - 20 ACRES 34-B U S FISH & WILDLIFE ~ 14 ACRES

35-A DONALD LEE BRANDENBURGER - 1 ACRE

35-B JOHN & LOUISE BARTEL FAM HOMESTEAD CEM - 1

36-A U S FISH & WILDLIFE - 41 ACRES

German Township School 11-4-2014 Kathy Wilner