SITE IDENTIFICATION

NDCRS	ARCHITECTURAL SITE FO	DRM					
PAGE 1							

UPDATE

SITS# 32_DU_1646

Field Code Oak Dale	#6	Site Na				
Map Quad Map Quad			ame			
LTL TWP146 LTL TWP LTL TWP LTL TWP	R	SEC14 SEC SEC SEC	QQQ		QQ5 QQ QQ QQ	
UTM		_N _E	ZONE NAD 192	7	NAD 1983	
City:				nim		$2 = E\frac{1}{2}$ $3 = S\frac{1}{2}$
Street Number:						$4 = W\frac{1}{2}$ 5 = NE ¹ / ₄
Street Name: 4th St N	W			-		6 = SE¼ 7 = SW¼
Urban Legal Descripti	on:			-		8 = NW1⁄4
SITE DATA						
Total # Architectural	Features:	1				
Fieldwork Date:	4/13/2016	-				
Reconnaissance Surv	ey 🗹	Intensive Surve	эу			
Project Title & Supervi	isor:					
Country Schoolhouse Project						
Report Title & Author(s):					
Additional Information	:					
SHSND USE Area of Significance Area of Significance Area of Significance	_ Ecozone		rified Site n-Site		CR Type	
Recorded By	And the second	Wilner	D	Date R	ecorded	1/24/2017
(First M	lame & Last Name)					(mm/dd/year)

Instructions to complete a digital version of this form: (1) Download a copy to your hard drive; (2) Open the saved blank copy; (3) Fill out the form; (4) Use the Save As command to rename the form appropriately and save; (5) *Print* and submit to SHSND.

State Historical Society of North Dakota

NDCRS 2009

NDCRS ARCHITECTURAL SITE FORM PAGE 2—Feature Data UPDATE							
Field Code Oak Dale #6	SITS# 32	DU 1646					
Complete one Page 2 for each architectural feature at the site.							
Architectural Feature #1							
Construction Date	Feature Type <u>9</u>	Condition 6					
Feature Date	Context_7	Plan Shape <u>5</u>					
Structural System 25	Primary Exterior 26	Style Other St	yle				
Original Owner's Ethnicity	Secondary Exterior	Architect/Build	der				
Other Information:							
Foundation Concrete	Stories1	-					
Roof/Cornice_Gable			-				
Window Double hung, several shuttered	1						
Dating Method(s):							
Feature Preservation Recommendation(s) (Check all that apply):							
Individual nomination							
Contributes to a potential district							
No nomination potential							
Potential district—feature would be a contributing element if other properties constitute a district							
Thematic nomination potential							
Component of a historic site or landscape							
Moved (specify all applicable choices)—a) relocation occurred within a historic period; b) recreates original site, orientation, landscape, & spatial relationships; c) compatible in context with neighboring structures; d) relocation has damaged eligibility							
Historical associations require further investigation							
Pecorded By Kethy	Wilner	Data Recorded	1/24/2017				
Recorded By Kathy (First Name & Last Name)	AA111161	Date Recorded	(mm/dd/year)				

Instructions to complete a digital version of this form: (1) Download a copy to your hard drive; (2) Open the saved blank copy; (3) Fill out the form; (4) Use the Save As command to rename the form appropriately and save; (5) Print and submit to SHSND.

State Historical Society of North Dakota

NDCRS 2009

NDCRS ARCHITECTURAL SITE FORM **PAGE 4—SITE DESCRIPTION**

Field Code Oak Dale #6

UPDATE

SITS# 32 DU 1646

Complete one Page 4 for the entire site.

2. Owner's Contact Information: Alan & Vickie Pennington

10929 4th St NW Killdeer ND 58640

3. Access (to rural areas):

4. Site Area (ft²):

5. Description of SETTING:

Recorded By (First Name & Last Name)

Kathy Wilner

Date Recorded

1/24/2017 (mm/dd/year)

Instructions to complete a digital version of this form: (1) Download a copy to your hard drive; (2) Open the saved blank copy; (3) Fill out the form; (4) Use the Save As command to rename the form appropriately and save; (5) Print and submit to SHSND.

State Historical Society of North Dakota

NDCRS 2009

NDCRS ARCHITECTURAL SITE FORM PAGE 5-SITE DESCRIPTION

UPDATE

Field Code Oak Dale #6

SITS# 32 DU 1646

6. Summary of ALL Site Features & Evaluation of Significance:

7. References/Comments: Kathy Wilner 366 43rd Ave SE Bowdon ND 58418

Recorded By (First Name & Last Name) Kathy Wilner


Date Recorded

1/24/2017 (mm/dd/year)


Instructions to complete a digital version of this form: (1) Download a copy to your hard drive; (2) Open the saved blank copy; (3) Fill out the form; (4) Use the Save As command to rename the form appropriately and save; (5) Print and submit to SHSND.



East Side



North Side



4/27/2016

bing maps


Notes

Type your notes here Oak Jale # 6 4/13/2016 Kathy Wilner DU



b bing

© 2016 Microsoft Corporation © 2016 HERE



Bing Maps