NDCRS ARCHITECTURAL SITE FORM PAGE 1

SITS# 32 ED 153

 $2 = E\frac{1}{2}$

3 = S½ 4 = W½

5 = NE¼ 6 = SE¼

7 = SW1/4 8 = NW1/4

SITE IDENTIFICATION South School on 4th St

Field Code		South School on 4 th St				Site Name Site Name		South School on 4 th St				
Map Quad Map Quad		New Rockford										
LTL LTL LTL LTL	TWP TWP TWP	149N	R R R	66W	SEC SEC SEC	32	QQQ QQQ QQQ	b	QQ QQ QQ QQ	8	Q Q Q Q	b
UTM UTM					N E		ZONE NAD 1	927	NAD	1983	S	Subsection: = N½

City: New Rockford ND 58356

Street Number:

Street Name: 4th St between 3rd and 4th Ave.

Urban Legal Description:

SITE DATA

Total # Architectural Features:

Fieldwork Date:

10/22/2010

Reconnaissance Survey

√

Intensive Survey

Project Title & Supervisor:

Country Schoolhouse Project

Report Title & Author(s):

Additional Information:

SHSND USE
Area of Significance
Area of Significance

Ecozone /

CR Type Z Verified Site Non-Site

ECF TF

Recorded By Kathy Wilner (First Name & Last Name)

Date Recorded

4/19/2011 (mm/dd/year)

NDCRS ARCHITECTURAL SITE FORM PAGE 2—Feature Data

Field Code

South School on 4th St

SITS#32 ED

Complete one Page 2 for each architectural feature at the site.

Architectural Feature # 1

Construction Date

Feature Type 9

Condition

6

Feature Date

Context 7

Plan Shape 6

Structural System

25

Primary Exterior

26

Style other style

Original Owner's Ethnicity

Secondary Exterior

Architect/Builder unknown

Other Information:

Foundation

Wood planking

Stories 1

Roof/Cornice hip roof

Window double hung, some old and some newer

Dating Method(s):

Feature Preservation Recommendation(s) (Check all that apply):

Individual nomination

Contributes to a potential district

No nomination potential

Will not contribute to a district

Potential district—feature would be a contributing element if other properties constitute a district

Thematic nomination potential

Component of a historic site or landscape

Moved (specify all applicable choices)—a) relocation occurred within a historic period; b) recreates original site, orientation, landscape, & spatial relationships; c) compatible in context with neighboring structures; d) relocation has damaged eligibility

Historical associations require further investigation

Recorded By Kathy Wilner
(First Name & Last Name)

Date Recorded

4/19/2011 (mm/dd/year)

Instructions to complete a digital version of this form: (1) Download a copy to your hard drive; (2) Open the saved blank copy; (3) Fill out the form; (4) Use the Save As command to rename the form appropriately and save; (5) Print and submit to SHSND.

NDCRS ARCHITECTURAL SITE FORM PAGE 3—Feature Data

Field Code

South School on 4th St

SITS# 32

ED

1. Feature Description, Integrity, Eligibility:

This school building measures 28 feet east to west and 28 feet north and south. It has wood lap siding with much of the paint worn away. There is a wide double door cut into the east wall to allow access to the building for storage. Near the southeast corner is one window with glass intact. Also facing east is the a 4' by 8' indent with an entry door. A light fixture at that corner indicates electricity but have no idea when that was installed. There are 5 windows to the south, some of them boarded up. More windows on the north side of the building are replacement windows.

There are asphalt shingles on the roof. We could not go into this school. I could see that the wood floor remained.

The building was moved to this location and there is no information about where it came from.

Recorded By Kathy Wilner (First Name & Last Name)

Date Recorded

4/19/2011 (mm/dd/year)

NDCRS ARCHITECTURAL SITE FORM PAGE 4—SITE DESCRIPTION

Field Code

South School on 4th St

SITS# 32

ED

Complete one Page 4 for the entire site.

2. Owner's Contact Information: Kyle Straabe 410 4th Ave S

New Rockford ND 58356

3. Access (to rural areas):

The school is located in New Rockford. It is on 4th St. between 3rd and 4th Avenues.

- 4. Site Area (ft2):
- 5. Site Description:

This building is in town with houses around it and a second school building to the north.

Recorded By Kathy Wilner (First Name & Last Name)

Date Recorded

4/19/2011 (mm/dd/year)

NDCRS ARCHITECTURAL SITE FORM PAGE 5—SITE DESCRIPTION

Field Code South School on 4th St

SITS# 32 ED

6. Summary of ALL Site Features & Evaluation of Significance:

7. References/Comments:

Recorder contact information: Kathy Wilner 366 43rd Ave SE Bowdon ND 58418


Recorded By Kathy Wilner (First Name & Last Name)

Date Recorded

4/19/2011 (mm/dd/year)


Instructions to complete a digital version of this form: (1) Download a copy to your hard drive; (2) Open the saved blank copy; (3) Fill out the form; (4) Use the Save As command to rename the form appropriately and save; (5) Print and submit to SHSND.

South Building



School located in New Rockford, no information about the school, 10/22/2010 East Side Kathy Wilner ED

School located in New Rockford, no information about the school 10/22/2010 South Side Kathy Wilner ED





School located in New Rockford, no information about the school, 10/22/2010 West Side Kathy Wilner ED



School located in New Rockford, no information about the school, North Side Kathy Wilner ED

10/22/2010

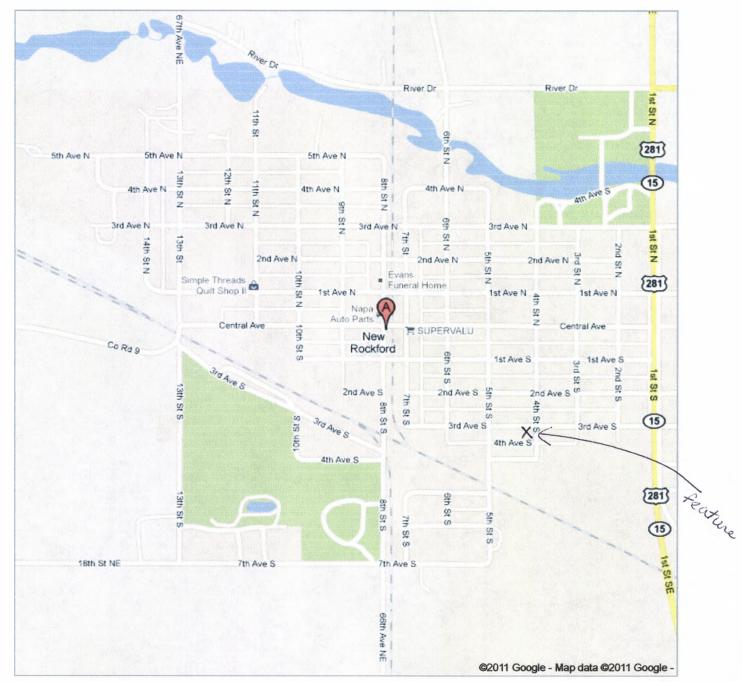
School located in New Rockford, no information about the school, North side Kathy Wilner ED

10/22/2010



Google maps Address New Rockford, ND 58356





South School Building

Lathy Wilner Eddy County 4-19-2011