NDCRS	ARCHITECTURAL FORM
	PAGE 1

UPDATE

Field Code Draegan School	SITS# 32 ^{EM}	958
Map Quad Temvik	Site Name Draegan School	
Map Quad	Site Name	
LTL T133 N., R76 W., Sec17 LTL TN., RW., Sec LTL TN., RW., Sec LTL TN., RW., Sec	QQQ of the QQ of the Q of t	1 = N½ 2 = E½ 3 = S½
NAD1983	_Zone <u>14N</u>	4 = W½ 5 = NE¼ 6 = SE¼ 7 = SW¼ 8 = NW½
Street Name: Hwy 83		
Urban Legal Description:		£
Total Number of Architectural Features:	1	
Fieldwork Date: 10/7/2021		
Reconnaissance Survey	Intensive Survey	
Project & Principal Investigator: Country School House Project Kathy Wilner 366 43rd Ave SE Bowdon ND 58418		
Contracting Firm or Agency Completing the Fo	orm:	
Additional Information:		
SHSND USE Component Study Unit Component	Verified Site CR Type _	
Recorded By: Kathy Wilne	Date Recorded: 11	/10/2021

NDCRS ARCHITECTURAL FORM PAGE 2 – Feature Data

UPDATE

Field Code Draegan S	ichool	SITS# 32 <u></u>	<u>958</u>
Complete one Page 2 fo	or each architectural feature	at the site.	
Architectural Feature # _	1		
Construction Date			
Feature Date <u>1900-19</u>	915		
Structural System Wo	od Frame		
Original Owner's Ethnicity	V	·	
Feature Type 9 - School	Church school		
Context <u>Education</u>			
Primary ExteriorWoo	d, Horizontal Siding	<u>.</u>	
Secondary Exterior			
Condition Good			
Plan Shape Rectang			
	=======================================		
	rete		
	ost covered		
	ate		
	n		
	ecommendation(s) (Check a		
Individual nomina	, , ,	а.а. арр.у,.	
Contributes to a p	ootential district		
No nomination po	otential		
Will not contribute	e to a district		
Potential district-	-feature would be a contributi	ng element if other properties	s constitute a district
Thematic nomina	tion potential		
Component of a l	nistoric site or landscape		
	andscape, and spatial relatior		oric period; b) recreates original ext with neighboring structures; d)
Historical associa	ations require further investiga	tion	A
Recorded By:	Kathy Wilner	Date Recorded:	11/10/2021

State Historical Society of North Dakota

NDCRS ARCHITECTURAL FORM PAGE 3 – Feature Data

	~	A ~	
 \mathbf{r}		\mathbf{r}	. н
,,	u	~	L

Fiold	Codo	Draegan	Schoo
гина	A PERMIT	Diaogan	901100

SITS# 32 EM 958

Complete one Page 3 for each architectural feature at the site.

1. Feature Description, Integrity, Eligibility:

This feature is a one room prairie school on a poured concrete foundation. The roof of the school is hip and on the south side it extends over an addition with a shed roof, all covered with wood shakes with metal capping and finials. A dormer is located on the west slope of the roof with a hip roof and metal capping. There is also a window opening on the west side of the dormer. The chimney is gone. The school measures 32 feet east to west and 24 feet north to south with the addition measureing 10 feet north to south and 12 feet east to west. The soffits are closed.

The siding begins with a rake board on all four sides of the school. The rest of the siding is 6 inch wood lap with 6 inch corner trim and waterboard at the bottom. The corner trim has a decorative piece at the top just at the rake board. There is a concrete pad leading to the entry. The exterior door is missing. A 5 panel wood door leads from the entry into the school. There is a coatroom to the left as you enter the school. A room to the right has a fuel oil tank in it. A small fuel door opens to the south in this room and earlier heat was likely coal. The windows are all double hung with all but two shuttered. There is one window in the coatroom, a bank of 6 on the north side and 4 more on the south side, most have glass. The floor is tongue and groove hardwood. The walls are finished with wallboard and wainscot. The angled ceiling had pressed tin at the flat top, most is gone. There is a blackboard on the south wall from a door leading into the addition to the east wall. A 5 panel wood door leads into the addition. I did not go into the addition as the floor can be seen falling away from the south side. Electricity was present at some point.

 Owner's Contact Information: Alden & Carol Draegen W1317 Rockvale Rd Ixonia Wi 53036

D		ded	Dv.	
RE	96:C)F		DV-	

Kathy Wilner

Date Recorded: 11/10/2021

NDCRS ARCHITECTURAL FORM PAGE 4 – Site Description

	, OI DATE
Field Code Draegan School	SITS# 32 EM 958

- 3. Site Area (ft2):
- 4. Description of Access and Site Setting:

Access to this school is right along Hwy 85 north of Linton. It is on the east side of the road about 4 miles north. This school sits on a rise and farm fields are all directions. Farms in the distance to the southeast, southwest and west.

5. Summary of ALL Site Features and Evaluation of Significance:

6. References/Comments: Kathy Wilner 366 43rd Ave SE Bowdon ND 58418

Recorded By:	Kathy Wilner	Date Recorded: 11/10/2021



East Side

Draegan School 10/7/2021 Kathy Wilner EM

North Side






West Side

Draegan School 10/7/2021 Kathy Wilner EM


South Side





Imagery ©2021 Maxar Technologies, USDA Farm/Service Agency, Map data ©2021 200 ft


Feature



view to S



view to E



view to N



view to W

1. N1 2. E1 3. S1 4. W1 5. NE1 6. SE1 7. SW1 8. NW1 9. C

	SITS # 3.2 EM 19.5.8 State County Site Number
	Field Code 1.3.3.7.61.73 Site Name
. D.	Map Quad JEMVIK
SITE I	Map Quad
SI	LTL Twp
	LTL Twp Twp R LILL Sec LILL QQQ LIL QQ LIL Q LILL Twp LILL R LILL Sec LILL QQQ LIL QQ LIL Q LILL Q
	LTL Twp R Sec QQQ QQ Q LTL Twp R Sec QQQ QQ Q
	SITE DATA
	City
ΤĀ	Street # Street #
E DATA	Street Name Street Name
SITE	# of Featuresa_
	FEATURE DATA
	Feature # Seature Type Condition
	Const Date 7 Context 5 Plan Shape
A	PORCH BUILDING MATERIALS
DAT	
FEATURE	Addition/Altered 2.6 Primary Exterior Finish Removed/None Secondary Exterior Finish
FEA	Ethnic <u>Puilder</u>
	Style Engineer O.7.2.118.8 Fieldwork Date Designer Architect
	Other Information
	Soil Association 4.9 Ecozone 🖂 Area Signf 🔟 MS Number
USE	Soil Association Lipitcozone La Area Signi Lipitcozone MS Number
SHSND	GCR Type ↓ Verified Site → Non-Site GECF GTF
SH	ு State Registry ட National Register
	Coder Schweigert Date Coded 7/21/88

NDCRS ARCHITECTURAL SITE FORM Page 2

Field Code CRM 761-18				SITS NUMBER
FEATURE # NAME IN NA	ME BLOCK			
BASEMENT yes no X unknown other Original X Altered FOUNDATION MATERIALS Brick Concrete Block Fieldstone Cut Stone X Poured Concrete Refaced Unknown Other	STORIES	CORNICE Metal Brick None Wood Other	Gable Hipped Deck Gambrel Flat Other	DATING METHOD Plat Map(s) County Atlas Date Block Sanborn Map(s) Topo Map(s) Other Plat Map(s)
EATURE DESCRIPTION & STATEMENT OF	INTEGRITY _			
	SIGNIF			
High Artistic Values Asso Rep. of type, period, Asso	al Landmark ciated with		locality	NOT SIGNIFICANT Too new Lacking integrity Not High Style Other
USTIFICATION OF SIGNIFICANCE				
ecorded by Schweigert				Date 7/21/88

NDCRS ARCHEOLOGICAL AND HISTORICAL SITE FORMS
Field Code 13376-17-2 Photo SITS SITS Number

