NDCRS ARCHITECTURAL FORM

PAGE 1 UPDAT

Field Code Joe Bush Cr	eek Township School		SITS# 32EM		
Map Quad Pollock NW (S Map Quad			Joe Bush Creek Tow		
LTL T129 N., R LTL TN., R LTL TN., R LTL TN., R NAD1983 UTM NAD1983 UTM	W., Sec W., Sec W., Sec	_ QQQ of the Q _ QQQ of the Q _ QQQ of the Q	QQ of the Q QQ of the Q QQ of the Q	1 = N½ 2 = E½ 3 = S½ 4 = W½ 5 = NE¾	
City:				6 = SE¼ 7 = SW¼ 8 = NW½	
Street Name:101st St	SW				
Urban Legal Description					
Total Number of Archite	ctural Features:	1			
Fieldwork Date:10	0/7/2021				
Reconnaissance Survey		Intensive Survey _			
Project & Principal Inves Country School House P Kathy Wilner 366 43rd Ave SE Bowdon ND 58418	•				
Contracting Firm or Age	ncy Completing the I	Form:			
Additional Information:					
SHSND USE Component Component Component		Verified Site _	CR Type		
Recorded By:	Kathy Wiln	er D	ate Recorded: 11	/11/2021	

NDCRS ARCHITECTURAL FORM PAGE 2 – Feature Data

UPDATE

Field Code Joe Bush C	reek Township School	SITS# 32	EM 9	982
Complete one Page 2 for Architectural Feature #	or each architectural feature at the	e site.		
Construction Date				
Feature Date1900-19				
	ood Frame			
	у			
	; Church school			
Primary Exterior <u>Woo</u>	d, Horizontal Siding			
Secondary Exterior				
Condition Fair				
Plan Shape Rectang	ular			
Style Other Style				
Architect/Builder				
	crete	Stories1		
WindowDouble hung op				
Dating Method(s)Estim	nate			
	on			
Feature Preservation R	ecommendation(s) (Check all that	t apply):		
Individual nomina	ation			
Contributes to a _l	potential district			
No nomination po	otential			
Will not contribute	e to a district			
	-feature would be a contributing ele	ment if other propert	ies cor	nstitute a district
Thematic nomina	•			
	historic site or landscape			
	Il applicable choices)—a) relocation andscape, and spatial relationships imaged eligibility			
Historical associa	ations require further investigation			
Recorded By:	Kathy Wilner	_ Date Recorded	: <u> </u>	11/11/2021

NDCRS ARCHITECTURAL FORM PAGE 3 – Feature Data

UPDATE

Field Code Joe Bush Creek Township School

SITS# 32 EM 982

Complete one Page 3 for each architectural feature at the site.

1. Feature Description, Integrity, Eligibility:

The feature is a one room prairie school on a poured concrete foundation. The hip roof is partially covered with wood shakes. There is a red brick chimney on the south slope and some of the top bricks have fallen off. The soffits are closed.

A rake board begins the siding under the eaves on all four sides of the school. The remaining siding is 6 inch wood lap and 4 inch corner trim with waterboard at the bottom. Three concrete steps lead to a concrete platform which takes you through the entry door opening. The floor is tongue and groove hardwood and it is falling away in the entry. The Interior school room floor has old grain covering it. The interior walls and angled ceiling were finished with beadboard. Most of the ceiling beadboard has fallen in. Three double hung window openings are located on the north side, with four more on the east side. The windows have a bit of framing and no glass. One more window opening is located on the east wall near the south end in the coatroom. A small opening near the south side on the west wall was likely a fuel door.


A barn sits to the southwest of the school. I did not document this barn.

Owner's Contact Information:
 Diana Pollock
 409 Lakeshore Dr
 Pollock SD 57648

Recorded By:	Kathy Wilner	Date Recorded: 11/11/2021	
--------------	--------------	---------------------------	--

NDCRS ARCHITECTURAL FORM

	PAGE 4 – Site D	escription	UPDATE
Field Code Joe Bush Creek Town	nship School	SITS# 32 EM	
3. Site Area (ft²):			
go east 1/2 mile to see the	e Setting: om Hwy 1804 north of Poll e school where the road cu north and hilly fields and pa	irves to the north. Th	
5. Summary of ALL Site Feature	es and Evaluation of Significar	nce:	
			4
6. References/Comments: Kathy Wilner 366 43rd Ave SE Bowdon ND 58418			
Recorded By:	Kathy Wilner	Date Recorded: 11/	11/2021




South Side

Joe Bush Creek Township School

10/7/2021

Kathy Wilner EM

West Side





North Side

Joe Bush Creek Township School 10/7/2021 Kathy Wilner EM

East Side






Imagery ©2021 Maxar Technologies, USDA Farm Service Agency, Map data ©2021

Feature




view to SW context



vien to SW



view to W



view to NE



view to E

32 EM 982 12 June 09

SITE I.D.	SITS # 3.2 E.M . 21.8.Z State County Site Number Field Code	1. N½ 2. E½ 3. S½ 4. W½ 5. NE¾ 6. SE¾ 7. SW¾ 8. NW¾ 9. C
SITE DATA	CityStreet #Street Name # of Features FEATURE DATA	
FEATURE DATA	Condition Const Date Feature Date PORCH Original Addition/Altered Removed/None Ethnic Style Condition Significance Plan Shape BUILDING MATERIALS Addition/Altered Removed/None Builder Engineer Designer Architect Other Information	
SHSND USE	Soil Association La Ecozone a Area Signf	

NDCRS ARCHITECTURAL SITE FORM Page 2

Field Cod	de CRM 262-12				SITS NUMBER
FEATURE A	# NAME IN NAME	ME BLOCK	· · · · · · · · · · · · · · · · · · ·	 	
yes X no unknown other WINDOWS X Original X Altered	FOUNDATION MATERIALS Brick Concrete Block Fieldstone Cut Stone Y Poured Concrete Refaced Unknown Other	STORIES	CORNICE Metal Brick None Wood Other	Gable Gable Hipped Deck Gambrel Flat Other	DATING METHOD Plat Map(s) County Atlas Date Block Sanborn Map(s) Topo Map(s) X Other Plat Map(s) Topo Map(s) Topo Map(s)
EATURE DESCR	RIPTION & STATEMENT OF	INTEGRITY			
				·	
		SIGNIFI	CANCE		
	SIGNIFICANT				Y NOT SIGNIFICANT
	tic Values — Asso be, period, — Asso	al Landmark ciated with ciated with ciated with	devel. of	locality	Too new X Lacking integrity X Not High Style Other
USTIFICATION	OF SIGNIFICANCE				
		· <u>···········</u>			
corded by	Schweigert				Date 7/21/88

NDCRS ARCHEOLOGICAL AND HISTORICAL SITE FORMS

Field Code 12978-34-3

Photo

SITS Number

