NDCRS ARCHITECTURAL FORM PAGE 1

Field Code Gimbel School Map Quad Hazelton NVV Map Quad	QQ of the QQ of the Q QQ of the QQ of the Q QQ of the QQ of the Q	Subsection 1 = N½
Map Quad Hazelton NW Map Quad LTL T	Site Name Gimbel School Site Name Gayton School #4 QQ 7 of the QQ 7 of the Q 6 QQ of the QQ of the Q	Subsection 1 = N½
LTL T134 N., R78 W., Sec3 Q	Site Name Gayton School #4 QQ 7 of the QQ 7 of the Q 6 QQ of the QQ of the Q	Subsection 1 = N½
LTL T134_ N., R78_ W., Sec3_ Q	QQ 7 of the QQ 7 of the Q 6 QQ of the QQ of the Q of the Q QQ of the QQ of the Q of the Q	Subsection 1 = N½
LTL TN., RW., Sec Q. LTL TN., RW., Sec Q. NAD1983 UTM 5144452 Z. NAD1983 UTM 386835 City: Street Number: Street Name: 67th St SW		
Urban Legal Description:		
Fieldwork Date:10/7/2021 In Project & Principal Investigator: Country School House Project Kathy Wilner 366 43rd Ave SE Bowdon ND 58418	itensive Survey	
Contracting Firm or Agency Completing the Form Additional Information:		
SHSND USE Component Study Unit Component Component	Verified Site CR Type	
Recorded By: Kathy Wilner	Date Recorded: 11/	11/2021

NDCRS ARCHITECTURAL FORM PAGE 2 – Feature Data

UPDATE

Field Code Gimbel School	ol	SITS# 32	EM	1005	
Complete one Page 2 for ea	ach architectural feature	at the site.			
Architectural Feature #1	_				
Construction Date					
Feature Date <u>1900-1915</u>					
Structural System Wood	Frame				
Original Owner's Ethnicity					
Feature Type 9 - School; Ch	urch school				
Context <u>Education</u>					
Primary ExteriorWood, F	lorizontal Siding				
Secondary Exterior					
Condition <u>Good</u>					
Plan Shape Rectangular					
Style Other Style					
Architect/Builder					
Foundation Poired concrete					
Roof/CorniceGable					
Window Doulbe hung, two ov					
Dating Method(s) School history					
Miscellaneous Information					
Feature Preservation Reco					
Individual nomination		<u></u> pp-//-			
Contributes to a pote	ntial district				
No nomination poten	tial				
Will not contribute to	a district				
Potential district—fea	ture would be a contributi	ng element if other proper	ties co	onstitute a distri	ct
Thematic nomination	potential				
Component of a histo	ric site or landscape				
	plicable choices)—a) reloo scape, and spatial relation ged eligibility				•
Historical association	s require further investigat	tion			
Pacorded By:	Kathy Wilner	Data Pacorda	ı.	11/11/2021	

NDCRS ARCHITECTURAL FORM PAGE 3 – Feature Data

U	P	D	4	Γ	E
_		_	-	-	_

Fiold	Codo	Gimbel	Schoo
	L -/ MINE	~11111111111	

SITS# 32 EM 1005

Complete one Page 3 for each architectural feature at the site.

1. Feature Description, Integrity, Eligibility:

The feature is a one room prairie school on a poured concrete foundation. The gable roof of the school and entry are covered with asphalt shingles put on over wood shakes. A yellow brick chimney is located at the north end at the peak of the roof. The soffits are closed.

A rake board begins the siding on the peak ends of the school and the entry. The rest of the siding is 6 inch wood lap with 4 inch wood corner trim. Concrete steps lead to the entry at the south end of the school where you find a locked 5 panel wood door. A window faces south in the entry. There are 6 double hung, 2 over 2 windows on the east side of the school. All have glass. One more 4 over 4 window is located on the south wall to the west of the entry. The walls and ceiling in the school are finished with wallboard and there is linoleum on the floor. Blackboards are located on the west and north walls of the school. There is wainscot on all the walls. Electricity was present in the school.

This school was in session from 1901 to 1959. The school has some desks as well as two electric stoves. After consolidation the school was used for a polling place and occasional neighborhood get-togethers.

2. Owner's Contact Information:

Leo Olehausen 6695 3rd Ave SW Hazelton ND 58544 Edward Wanner Po Box 60

260 67th St SW Hazelton ND 58544

Recorded By: _

Kathy Wilner

Date Recorded: 11/11/2021

NDCRS ARCHITECTURAL FORM PAGE 4 – Site Description

U	ΡI	DΑ	T	Ε
---	----	----	---	---

	; OI BAIL
Field Code Gimbel School	SITS# 32 EM 1005

- 3. Site Area (ft²):
- 4. Description of Access and Site Setting:

Access to this school is from Hwy 1804 on 67th St SW. Go east on 67th St SW 4 and 1/2 miles to see the school on the north side of the road. There is a farm just across the road to the south and another west of the school with farm land all directions.

5. Summary of ALL Site Features and Evaluation of Significance:

6. References/Comments: Kathy Wilner 366 43rd Ave SE Bowdon ND 58418

Recorded By:	Kathy Wilner	Date Recorded: 11/11/2021	
recolued by.	rtainy remitor	Date Recorded. """	



South Side

Gimbel School

10/7/2021

Kathy Wilner

EM

West Side






East Side

Gimbel School


10/7/2021

Kathy Wilner

EM



North Side



Imagery ©2021 Maxar Technologies, USDA Farm Service Agency, Map data ©2021 200 ft

Feature

TYS 0

ewart will coronday in from like lars at and also in Gift laughter, but, died

te held he her may be erstate



By VERDA SEEKLANDER for the Tribune

Old Gimbel School southeast of Hazelton gets a fresh coat of paint for a Gimbel family reunion.

Neigbors spruce up empty school for family reunion

By VERDA SEEKLANDER, Tribune Correspondent

HAZELTON — Friends and neighbors gathered last week to spruce up the old Gimbel School, about 13 miles southeast of here.

Erma Diaz, a graduate of Gimbel School, her husband Henry, and Bill Beseler and his son, Brian, from Yuma, Ariz., pitched in to help. Brian is working for an Eagle Scout Award.

Windows are now sparkling clean. And new curtains and wallpaper are up. The school, and even two "outhouses" were painted.

Everything was readied for Saturday when some 150 descendants of Heinrich and Katherina Gimbel made their "tag-along" trip down memory lane to the school located across from the old Gimbel farmstead and then on to the cemetery that also bears the family name.

The school stands as a link with the past, providing a common bond for families and friends who still live in the area.

The sign painted above the schoolhouse door reads "Gayton School No. 4, 1901-1959." The school closed after several districts reorganized and students began attending Hazelton-Moffit School.

After that, the school was used for a polling place and occasional neighborhood get-togethers, but it began showing signs of deterioration after sitting empty for years.

Lorraine Baker said the Gayton Homemakers Club has been keeping up the school for about 20 years. "One year we were sitting on the steps outside of school on election day and I said 'Why don't the homemakers keep up the school and the cemetery?' and we did."

Until two years ago, the Homemakers held German suppers each October to raise money for upkeep on the school and cemetery. Baker's husband, Ervin, said more than 200 people showed up annually for the supper at the tiny country school, which was barely large enough for the up to 20 students that once attended school there.

Many of the ethnic food lovers ate at makeshift tables outside. "And you couldn't depend on the weather," Ervin said. "I even brought my fish house up for them to sit in."

As for the Gimbel clan, Lilly Gimbel says they will have an open house today from 2 to 4 p.m. at the Hazelton Community Center.

Wanto and Source for



MBEL

imbel, ost





Cnv0011.jpg




Cnv0012.jpg



Cnv0013.jpg





Cnv0015.jpg



Cnv0016.jpg





Cnv0017.jpg

SITE I.D.	SITS # 3.2 EM 1005 State County Site Number Field Code 1.3.4.7832. Site Name Map Quad 4.4.2.6.2.1.0.N. N.W. Map Quad 4.4.2.6.2.1.0.N. N.W. LTL Twp 1.3.4 R 2.6. Sec 3 QQQ 6 QQ 6 Q 6 LTL Twp 2.3.4 R 3.6 Sec 3 QQQ 6 QQ 6 Q 6 LTL Twp 1.3.4 R 3.6 Sec 3 QQQ 6 QQ 6 Q 6 LTL Twp 1.3.4 R 3.6 Sec 9 QQQ 9 QQ 9 Q 1 LTL Twp 1.3.4 R 3.6 Sec 9 QQQ 1 QQ 1 Q 1 LTL Twp 1.3.4 R 3.5 Sec 9 QQQ 1 QQ 1 Q 1 LTL Twp 1.3.4 R 3.5 Sec 9 QQQ 1 QQ 1 Q 1 LTL Twp 1.3.4 R 3.5 Sec 9 QQQ 1 QQ 1 Q 1 LTL Twp 1.3.4 R 3.5 Sec 9 QQQ 1 QQ 1 Q 1 LTL Twp 1.3.4 R 3.5 Sec 9 QQQ 1 QQ 1 Q 1 LTL Twp 1.3.4 R 3.5 Sec 9 QQQ 1 QQ 1 Q 1 LTL Twp 1.3.4 R 3.5 Sec 9 QQQ 1 QQ 1 Q 1 LTL Twp 1.3.4 R 3.5 Sec 9 QQQ 1 QQ 1 Q 1 LTL Twp 1.3.4 R 3.5 Sec 9 QQQ 1 QQ 1 Q 1	1. N½ 2. E½ 3. S½ 4. W½ 5. NE 6. SE 7. SW 8. NW 9. C
	SITE DATA	
SITE DATA	City	
FEATURE DATA	PORCH PORCH BUILDING MATERIALS Addition/Altered Addition/Altered Removed/None Building Materials Building Materials Addition/Altered Removed/None Building Materials Builder Engineer Designer Architect Other Information	
SHSND USE	Soil Association 49 Ecozone 2 Area Signf	

NDCRS ARCHITECTURAL SITE FORM Page 2

Field Code CRM262-73				SITS NUMBER
FEATURE #/ NAME IN NAM	E BLOCK			
yes X no unknown other WINDOWS Y Original Altered POUNDATION MATERIALS Brick Concrete Block Fieldstone Cut Stone X Poured Concrete Refaced Unknown Other	STORIES 1 1 1/2 2 2 1/2 3 Other	CORNICE Metal Brick None Wood Other	ROOF TYPE X Gable Hipped Deck Gambrel Flat Other	DATING METHOD Plat Map(s) County Atlas Date Block Sanborn Map(s) Topo Map(s) X Other Plat Map(s) Other
FEATURE DESCRIPTION & STATEMENT OF I	NTEGRITY			
	CICNIE	CANCE		
High Artistic Values Associated Asociated Associated Associated Associated Associated Associated As	ciated with	significan devel. of significan	locality	<pre> X NOT SIGNIFICANT Too new Lacking integrity Not High Style Other </pre>
UCTIC TOATTON OF CLONE TOANCE				
ecorded by Schureigert				Date 7/21/88

NDCRS ARCHEOLOGICAL AND HISTORICAL SITE FORMS Field Code 13478-3-2 Photo SITS Number

