NDCRS ARCHITECTURAL FORM PAGE 1

Field Code Braddock Threshers	SITS# 32EM	1210
Map Quad Braddock	Site Name Braddock Threshers	
Map Quad	Site Name	
LTL T 136 _ N., R 75 _ W., Sec 27 LTL T N., R W., Sec LTL T N., R W., Sec LTL T N., R W., Sec	QQQ of the QQ of the Q QQQ of the QQ of the Q QQQ of the QQ of the Q	1 = N½
City:		7 = SW1/4
Street Number:	4	8 = NW¼
Street Name: 16th Ave SE		
Urban Legal Description:		
Total Number of Architectural Features:	1	
Fieldwork Date: 10/7/2021		
Reconnaissance Survey	Intensive Survey	
Project & Principal Investigator: Country School House Project Kathy Wilner 366 43rd Ave SE Bowdon ND 58418		
Contracting Firm or Agency Completing the F	orm:	
Additional Information:		
SHSND USE Component Study Unit9 Component	Verified Site CR Type	2
Recorded By: Kathy Wilne	Date Recorded: 11/9	0/2021

NDCRS ARCHITECTURAL FORM PAGE 2 – Feature Data

Field Code Braddock Threshers	SITS#	32 <u>EM</u>	
Complete one Page 2 for each architectural feature at the	site.		
Architectural Feature #1			
Construction Date			
Feature Date <u>1900-1915</u>			
Structural System Wood Frame			
Original Owner's Ethnicity			
Feature Type _9 - School; Church school			
Context <u>Education</u>			
Primary Exterior Wood, Horizontal Siding			
Secondary Exterior			
Condition Excellent			
Plan Shape Rectangular			
Style Other Style			
Architect/Builder			
Foundation Concrete	Stories 1		
Roof/Cornice Hip			
Window Replacements			
Dating Method(s)Estimate			
Miscellaneous Information			
Feature Preservation Recommendation(s) (Check all that	apply):		
Individual nomination			
Contributes to a potential district			
No nomination potential			
Will not contribute to a district			
Potential district—feature would be a contributing ele	ment if other prop	perties consti	tute a district
Thematic nomination potential			
Component of a historic site or landscape			
Moved (specify all applicable choices)—a) relocation site, orientation, landscape, and spatial relationships;relocation has damaged eligibility			. ,
Historical associations require further investigation			
Recorded By:Kathy Wilner	_ Date Record	led:	11/9/2021

NDCRS ARCHITECTURAL FORM PAGE 3 – Feature Data

Field Code Bra	ddock Threshers	SITS# 32 EM	

Complete one Page 3 for each architectural feature at the site.

1. Feature Description, Integrity, Eligibility:

The feature is a one room prairie school on a concrete foundation. The hip roof is covered with asphalt shingles. There is no chimney. Soffits are closed. The school measures 22 feet north to south and 18 feet east to west.

The siding begins with a rake board on all four side of the school. The remainder of the siding is 6 inch wood lap with 6 inch wood corner trim. There is a two panel wood door that gives entry from a wood porch. To either side of the entry door are new fixed pane windows. The south side has three new windows with two double hung and one fixed pane. Two more fixed pane windows are on the east side. The windows fill the size of the original openings and there are decorative cornices at the top of the windows inside. You step into an entry area just inside the door and there is a coatroom to the right. Another small room to the left is reached from the school room, not the entry. The walls of the two small rooms go up 8 feet and are open across the top into the school room. There is wainscot throughout. Wallboard finishes the walls and ceiling. Blackboards are located along the length of the north wall that corners around to the east wall up to the north most window. There is a smaller blackboard at the southeast corner from the east window to the first of the south windows. The floor is tongue and groove hardwood. Light fixtures would indicate electricity was present at some point.


The school was moved to the threshing grounds in 1984.

 Owner's Contact Information: South Central Threshers Assoc. 5855 16th St SE Braddock ND 58524

Recorded By:	Kathy Wilner	Date Recorded: 11/9/2021	

NDCRS ARCHITECTURAL FORM PAGE 4 - Site Description

Fie	eld Code Braddock Thresh	ers	SITS# 32 EM	
3. 8	Site Area (ft²):			
-	association ground. The	ster of buildings on the	he north side of Braddock. It is a thres rest of 16th Ave SE as you go out of Br rounds are seen near the school.	
5.	Summary of ALL Site Feature	es and Evaluation of Sigr	nificance:	
	References/Comments: Kathy Wilner 366 43rd Ave SE Bowdon ND 58418			
Re	ocorded By:	Kathy Wilner	Date Recorded: 11/9/2021	




South Side

Braddock Threshers

10/7/2021

Kathy Wilner

EM



East Side




West Side

Braddock Threshers


10/7/2021

Kathy Wilner

EM



North Side



Imagery ©2021 Maxar Technologies, USDA Farm Service Agency, Map data ©2021 200 ft

Feature