State Historical Society of North Dakota

	PAGE 1	
Field Code KLJ-GOV-201	SITS# 32 _ GV _ 🛴	294
SITE IDENTIFICATION		· · · · ·
Map Quad <u>Wannagan Creek West</u>		hool
Map Quad	Site Name Westerheim Hall	State
LTL TWP142 R103 SEC	<u></u>	Q 8
LTL TWP R SEC .		Q
LTLTWP R SEC .		Q
LTL TWP R SEC .	QQQ QQ	Q
UTM 5216510 N	ZONE 13N	Subsection:
UTM 594759 E	NAD 1927 NAD 1983 🖌	$1 = N\frac{1}{2}$
		$2 = E^{1/2}$
City:		3 = S <sup>1</sup> / <sub>2</sub>
Street Number:		$4 = W^{1/2}$
		5 = NE¼ 6 = SE¼
Street Name:		$7 = SW^{1/4}$
		8 = NW1⁄4
Urban Legal Description:		
SITE DATA		
Total # <u>Architectural</u> Features:1		
<b>E 1 1 1 1 1 1 1 1 1 1</b>		
Fieldwork Date:9/28/2011		
Reconnaissance Survey Intens	ive Survey 🗸	
,		
Project Title & Supervisor:		
Golden Valley Road		
Duane Klinner		
Report Title & Author(s):		
Golden Valley Road Improvement: A Class III	Cultural Resource Inventory, Golden Valle	y County, North
Dakota	-	
Duane Klinner		
Additional Information: Ruilt on a appeal last up	and an a taumahin hall	
Additional Information: Built as a school, last us		
SHSND USE		_
Area of Significance <u>2</u> Ecozone <u>2</u>	2 Verified Site CR Type	- Z
Area of Significance Ecozone	Non-Site	
Area of Significance Ecozone		
Recorded By Duane Klinn	er Data Dagada i	9/28/2011
Recorded By Duane Klinn (First Name & Last Name)	Date Neoviaca	(mm/dd/year)
Instructions to complete a digital version of this form: blank copy; (3) Fill out the form; (4) Use the Save As		
and submit to SHSND.	and to rename the form appropriately an	ia save, (u) r nin

NDCRS ARCHITECTURAL SITE FORM PAGE 1

NDCRS ARCHITECTURAL SITE FORM PAGE 2—Feature Data				
Field Code <u>KLJ-GOV-201</u> Complete one Page 2 <u>f</u>	or each architectural fea	SITS# 32 <u>GV</u> _ <u>ture</u> at the site.	•	
Architectural Feature # _	1			
Construction Date	Feature Type <u>9</u>	Condition 6		
Feature Date 7	Context 7	Plan Shape	2	
Structural System 25	Primary Exterior <u>1</u>	Style_Other S	tyle	
Original Owner's Ethnicity	Secondary Exterior	Architect/Buil	der	
Other Information: Style is a small, wood frame	d local school building that was	last used as a local towns	hip hall	
Foundation Concrete	n an thuir a Thuir an thuir an thui	Stories1		
Window Windows covered w	ith plywood, most are intact. O	penings appear intact		
Roof/Cornice Gable/cornice	is box style with plan rough boa	rds		
Dating Method(s): Estimated	date range of 1940s			
Feature Preservation Re	commendation(s) (Check a	ll that apply):		
Individual nomination	i i			
Contributes to a pote	ntial district			
No nomination poten	tial			
Will not contribute to	a district			
Potential district—fea	ature would be a contributing ele	ment if other properties co	onstitute a district	
Thematic nomination	potential			
Component of a histo	oric site or landscape			
recreates original site	plicable choices)—a) relocation e, orientation, landscape, & spat ctures; d) relocation has damag	ial relationships; c) compa		
✓ Historical association	s require further investigation			
Recorded By	Duane Klinner	Date Recorded	9/28/2011	
	Name & Last Name)		(mm/dd/year)	

Instructions to complete a digital version of this form: (1) Download a copy to your hard drive; (2) Open the saved blank copy; (3) Fill out the form; (4) Use the Save As command to rename the form appropriately and save; (5) *Print* and submit to SHSND.

**NDCRS 2009** 

## NDCRS ARCHITECTURAL SITE FORM PAGE 3—Feature Data

SITS# 32 GV

Field Code KLJ-GOV-201

## 1. Feature Description, Integrity, Eligibility:

The feature consists of an abandoned school that was last used as a local township hall. The building has two components--the main component, and a vestibule on the south side. A sign on the north side of the building reads: "WESTERHEIM HALL."

The vestibule measures approximately 8 feet in width and 6 feet in depth, with a door on the south side. The door has a window, but no windows are located on the east and west sides of the vestibule. The roof of the vestibule is of gable-style, with boxed cornice and wood shingles.

The main component measures approximately 28 feet north-south by 20 feet east-west. The roof is of gable style with boxed cornice, and is covered with wood shingles. A chimney extends above the roof at the north peak. The west side has two windows, and the east side has four. All of the windows are covered with plywood.

The building appears to retain the integrity of design, location, setting, materials, workmanship, feeling, and association.

The eligibility of the building is currently unknown, although it may be eligible as a thematic nomination. Further research by a qualified architectural historian would be recommended if the building is to be impacted.

Recorded By	Duane Klinner	Date Recorded	9/28/2011	
	(First Name & Last Name)		(mm/dd/year)	
Instructions to complete a digital version of this form: (1) Download a copy to your hard drive; (2) Open the saved				

blank copy; (3) Fill out the form; (4) Use the Save As command to rename the form appropriately and save; (5) *Print* and submit to SHSND.

State Historical Society of North Dakota

**NDCRS 2009** 

## NDCRS ARCHITECTURAL SITE FORM PAGE 4—SITE DESCRIPTION

### Field Code <u>KLJ-GOV-201</u> Complete one Page 4 for the entire site.

SITS# 32 \_GV

2. Owner's Contact Information:

Unknown

3. Access (to rural areas):

From the I-94 exit for Camel Hump Dam drive west for 0.5 miles, north for 5 miles, and east for 1 mile. From this point continue north and east on the gravel county road for 6.1 miles. The site is located to the south of the road.

4. Site Area (ft<sup>2</sup>): 2,000

5. Site Description:

The site consists of an abandoned school house that was last used as a local township hall. The site is located in a rural setting on an upland flat bounded to the west by a wide, low area, and to the east by a higher hill. The upland flat extends to the south and north. A maintained county road is located to the north of the site, and the surrounding area is used for cultivation. The main building has an overall measurement of approximately 28 feet north-south, by 20 feet east-west, with a vestibule on the south side, which measures about 8 feet east-west by 6 feet north-south.

Recorded By\_\_\_

(First Name & Last Name)

**Date Recorded** 

9/28/2011 (mm/dd/year)

Instructions to complete a digital version of this form: (1) Download a copy to your hard drive; (2) Open the saved blank copy; (3) Fill out the form; (4) Use the Save As command to rename the form appropriately and save; (5) *Print* and submit to SHSND.

## NDCRS ARCHITECTURAL SITE FORM PAGE 5—SITE DESCRIPTION

# Field Code KLJ-GOV-201 SITS# 32 GV 6. Summary of All Site Features & Evaluation of Site Significance:

The site consists of one feature, an abandoned school that was last used for a township hall. The building consists of a vestibule and the main components. The site area was set at 40 feet east-west by 50 feet north-south.

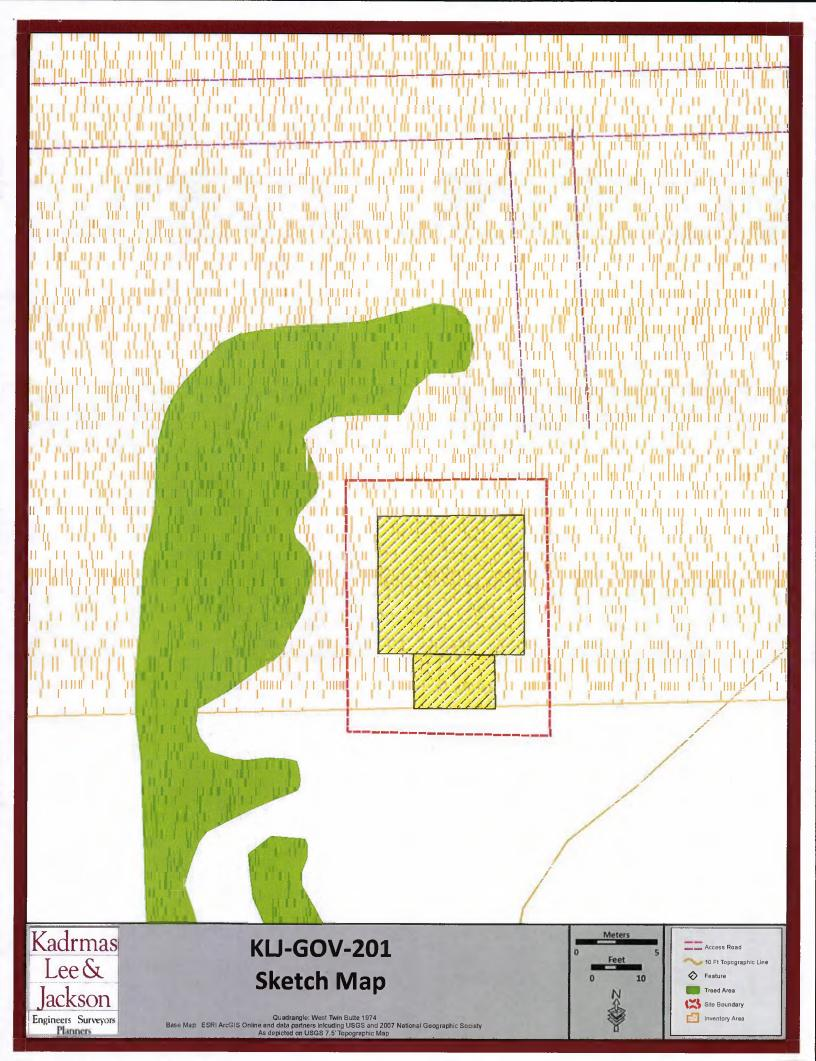
The building appears to retain good integrity, and is currently unevaluated for the National Register of Historic Places. It is possible that the building would be eligible under a thematic nomination. Further research by a qualified architectural historian is recommended prior to any impact from federally-aided projects.

#### 7. References/Comments:

It is the understanding of Kadrmas, Lee & Jackson, Inc., that the site will be avoided by the project.

Recorded By	Duane Klinner	Date Recorded	9/28/2011
-	(First Name & Last Name)		(mm/dd/year)

Instructions to complete a digital version of this form: (1) Download a copy to your hard drive; (2) Open the saved blank copy; (3) Fill out the form; (4) Use the Save As command to rename the form appropriately and save; (5) *Print* and submit to SHSND.



### State Historical Society of North Dakota Field Code KLJ-GOV-201




Figure 3: Overview of site KLJ-GOV-201, view to the southwest.




Figure 4: Overview of site KLJ-GOV-201, view to the northeast.

### State Historical Society of North Dakota Field Code KLJ-GOV-201

NDCRS 2009 SITS# 32GV



Figure 5: Overview of site KLJ-GOV-201, view to the southeast.




Figure 6: Overview of site KLJ-GOV-201, view to the northwest.

Recorded By Kelly Morgan and Duane Klinner

Date Recorded

09/28/2011

SITS# 32GV

### Field Code KLJ-GOV-201



Figure 7: Overview of the marker at site KLJ-GOV-201, view to the south.

**Recorded By** Kelly Morgan and Duane Klinner

Date Recorded

09/28/2011