101

NDCRS ARCHITECTURAL SITE FORM PAGE 1

OTT IDENTIFICATION				SITS# 32_	HT /0/
SITE IDENTIFICATION	-1		Frake	sted Cast	Ve School
Field Code Enchanted Castle School	<u> </u>		ame <i>FIMMA</i> ame	nea carr	IC School
Map Quad Negent Map Quad			***************************************		nd-day appendix and a second day and a s
LTL TWP R 95 LTL TWP R LTL TWP R LTL TWP R	. SEC _ . SEC _		QQQ QQQ QQQ	QQ ##	a a
UTM			ZONE NAD 1927	_ _ NAD 1983	Subsection: 1 = N½
City: Regent ND					$2 = E\frac{1}{2}$ $3 = S\frac{1}{2}$
Street Number: 607			uden nem sie der de klein de kommitten de kommissie de		$4 = W\frac{1}{2}$ $5 = NE\frac{1}{4}$
Street Name: Main St.	······				6 = SE½ 7 = SW¼
Urban Legal Description:			and an annual state of the stat		8 = NW1/4
SITE DATA					
Total # Architectural Features:	1	- Constant			
Fieldwork Date: 10/30/2012	and the second s				
Reconnaissance Survey	Intensi	ve Surv	ey		
Project Title & Supervisor: Country Schoolhouse Project					
Report Title & Author(s):					
Additional Information:	nasusanijasiina ankististist ist		A TOTAL TOTA		and the same of th
SHSND USE Area of Significance Ecozone Area of Significance Ecozone			rified Site	_ CR Tyr	2
Recorded By Kat (First Name & Last Name	thy Wilne	<u>r</u>	Date	Recorded	11/18/2012 (mm/dd/year)

NDCRS ARCHITECTURAL SITE FORM PAGE 2—Feature Data

ield Code Enchanted Castle School		SITS# 32_	HT
Complete one Page 2 <u>for e</u>	e <u>ach architectural feature</u> a	t the site.	
Architectural Feature #1	···		
Construction Date	Feature Type9	Condition 6	**********
Feature Date	Context 7	Plan Shape <u>5</u>	
Structural System 24 25	Primary Exterior <u>26</u>	Style Other St	yle
Original Owner's Ethnicity	. Secondary Exterior	Architect/Build	der
Other Information:			
Foundation concrete		Stories1_	-
Roof/Cornice gable with shed roo	f on addition at the back		
Window Double hung, all covered			
Dating Method(s): Profession	onal estimate of	4	
Thematic nomination pote Component of a historic s Moved (specify all application recreates original site, original)	district strict would be a contributing element if ential site or landscape able choices)—a) relocation occurrentation, landscape, & spatial relar	other properties cored within a historic tionships; c) compa	period; b)
——with neighboring structure ——Historical associations red	es; d) relocation has damaged elig	ibility	
Recorded By K		ate Recorded	11/18/2012 (mm/dd/year)

NDCRS ARCHITECTURAL SITE FORM PAGE 3—Feature Data

Field	Code Enchanted Castle School	SITS# 32 <u>HT</u>
-------	------------------------------	--------------------

Complete a Page 3 for each feature.

1. Feature Description, Integrity, Eligibility:

The feature is a one room prairie school moved to it's present location in the yard of Regent School. The building was moved to this location to be used as a dog kennel for hunters staying in the Enchanted Castle Hotel. School measures 28 feet north to south and 18 feet east to west. The building has asphalt shingles on both the main body and the shed. No chimney remains. There is 6 inch lap siding with 6 inch corner trim boards. Wide trim boards finish the walls on the north and south just under the roof. Wide trim boards run under the roof on the east and west sides of the shed. It looks like the shed was built at the same time as the school because the siding doesn't show a seam between the two. Most of the windows are covered with one on the east side uncovered with glass intact. At the north end of the school it looks like a door was closed up and there are also two smaller covered openings, most likely windows. There are small windows on the east and west near the south end of the school, provided light in the entry. The door leading into the school is a tired, 5 panel wood door. This leads into the entry that still has nails for coats on a piece of wood attached to the lathe and plaster wall. There is wainscot in the school. The floor is tongue and groove hardwood. The ceiling is wall board and there are electric fixtures. Blackboards run the length of the west wall.

Recorded By	Kathy Wilner	Date Recorded	11/18/2012
•	Name & Last Name)		(mm/dd/vear)

NDCRS ARCHITECTURAL SITE FORM PAGE 4—SITE DESCRIPTION

Recorded By	Kathy Wilner	Date Re	corded 11/18/2012	2
outer directions.				
This school is sitting in a other directions.	a school yard, the high scl	nool is to the west, playgr	ound to the south and hou	uses
5. Description of SETTIN				
4. Site Area (ft²):				
,	,			
3. Access (to rural areas):			
•				
Regent N 58650				
Gary Greff Box 184				
2. Owner's Contact Infor	mation:			
Complete one Page	4 for the entire site	<u>.</u>		
Field Code Enchanted			ITS# 32 <u>HT</u>	hinistrativini

Field Code Enchanted Castle School

SITS# 32_HT

NDCRS ARCHITECTURAL SITE FORM PAGE 5—SITE DESCRIPTION

References/Comments: athy Wilner 86 43rd Ave SE owdon ND 58418	ecorded	I By(First Name & L	Kathy Wilr	ner	_ Date Re	corded1	1/18/2012 (mm/dd/year)
athy Wilner 66 43rd Ave SE owdon ND 58418		. <u>.</u>	17-41 1891-			, , ,	4/40/0040
athy Wilner 66 43rd Ave SE							
athy Wilner 66 43rd Ave SE	JOWUUH IN	D 30410					
athy Wilner							
References/Comments:							
	Reference	ces/Comments:					




East Side

Enchanted Castle School 10/31/2012

Kathy Wilner HT

South Side






West Side

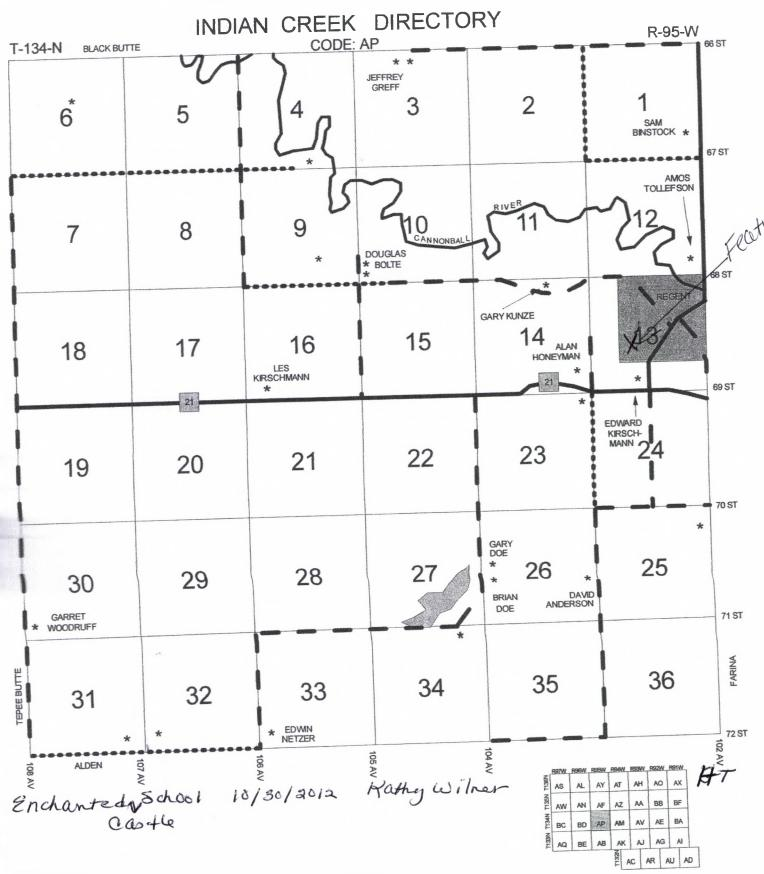
Enchanted Castle School

10/30/2012

Kathy Wilner HT

North Side





HETTINGER COUNTY

© COPYRIGHT 2000 GREAT PLAINS DIRECTORY SERVICE