

NDCRS ARCHITECTURAL SITE FORM **UPDATE** PAGE 1 Like-a-Fish Hook School SITS# 32 MN Field Code SITE IDENTIFICATION Site Name Like a Fish Hook School Map Quad_ Map Quad_ Site Name_ LTL ___TWP 153 SECL QQQ 6 QQ 7 Q 7 LTL ___TWP_ SEC_ QQQ_ QQ _ Q LTL ___TWP _ R_ SEC _____ QQQ_ QQ_ LTL ___TWP_ SEC_ QQQ QQ NAD 1983, UTM_ ZONE __ Subsection: NAD 1983, UTM_ $1 = N\frac{1}{2}$ $2 = E\frac{1}{2}$ Plaza City: $3 = 5\frac{1}{2}$ $4 = W\frac{1}{2}$ Street Number: _ $5 = NE\frac{1}{4}$ $6 = SE\frac{1}{4}$ 5th Ave and Berthold Street Street Name: $7 = SW\frac{1}{4}$ 8 = NW1/4 Urban Legal Description: ___ SITE DATA Total # Architectural Features: Fieldwork Date: __ Reconnaissance Survey Intensive Survey ____ Project & Principal Investigator: Report Title & Author(s): Contracting firm or Agency completing the form: Additional Information: SHSND USE Area of Significance Ecozone Verified Site **CR Type** Area of Significance _ Ecozone Area of Significance Ecozone

7/5/2019

(mm/dd/year)

Date Recorded

Kathy Wilner

(First Name & Last Name)

Recorded By

NDCRS ARCHITECTURAL SITE FORM PAGE 2—Feature Data

UPDATE

TAGE Z-4 Cutare Data	OFDATE		
Field Code Like a Fish Hook School	SITS# 32 MN 668		
Complete one Page 2 for each architectural feature at the	e site.		
Architectural Feature #			
Construction Date Feature Type9	Condition 7		
Feature Date 2 Context 7	Plan Shape——		
Structural System 25 Primary Exterior 26	Style Not Applicable		
Original Owner's Ethnicity — Secondary Exterior N/A	Architect/Builder		
Other Information:			
Poured concrete Foundation	Stories 1		
Roof/Cornice Gable	_otories		
Window Double hung, glass			
Dating Method(s):			
Feature Preservation Recommendation(s) (Check all that apply): Individual nomination Contributes to a potential district No nomination potential Will not contribute to a district Potential district—feature would be a contributing element if other properties constitute a district Thematic nomination potential Component of a historic site or landscape Moved (specify all applicable choices)—a) relocation occurred within a historic period; b) recreates original site, orientation, landscape, & spatial relationships; c) compatible in context with neighboring structures; d) relocation has damaged eligibility Historical associations require further investigation			
Recorded By Kathy Wilner (First Name & Last Name) Date F	Recorded 7/5/2019 (mm/dd/year)		

NDCRS ARCHITECTURAL SITE FORM PAGE 3—Feature Data

U	РΓ	A)	TF
_		//	-

Field Code Like a Fish Hook

SITS# 32

MN 668

Complete a Page 3 for each feature.

1. Feature Description, Integrity, Eligibility:

The feature has been previously documented, this will update a bit. The building was documented as a church however it also fits the criteria of a school as they used it for both. It was built in 1880 as a Mission Church/School at Fort Berthold. Fun fact for this building is that a wall had to be constructed down the middle of the building as there were tribes who did not care for each other and were unwilling to share the space.

The roof of the building was recently replaced and they put metal that has the look of asphalt shingles on it. They had problems with leaking with asphalt shingles so solved the problem with metal sheeting. A concrete chimney is located on the south sloe near the peak. The soffits are open. The entry of the building has a belfry above the entry with a bell. The entry measures 10 feet square and is nearly three storie high with the look of a church spire. The top of the belfry roof is covered with asphalt shingles.

There is a rake board at the peak ends of the building. The siding is 6 inch wood lap and 4 inch wood corner trim with fair paint protecting it. A ramp leads to the double door of the entry. There are two double hung windows on the north side, three on the south and a pair on the west side. One more double hung window is located on the west wall of the entry. All glass intact. The entry walls and ceiling are all finished with pressed tin. The interior of the main part of the building has lathe and plaster walls and ceiling with some of the ceiling in need of repair as they had some water damage. The floor is tongue and groove hard wood. There are no blackboards and no wainscot. They do have electricity.

This building is the Plaza Museum and they have a nice display of artifacts.

Recorded By Kathy Wilner	Date Recorded 7/5/2019	
(First Name & Last Name)	(mm/dd/year)	

NDCRS ARCHITECTURAL SITE FORM PAGE 4—SITE DESCRIPTION

UPDATE

(mm/dd/year)

Field Code Like a Fish Hook School	SITS# 32 MN 668
Complete one Page 4 for the entire site.	
Owner's Contact Information: City of Plaza	
Access (to rural areas): It is located at the corner of Berthold Street and 5th Avenue, i	n the northwest part of town.
4. Site Area (ft²):	
 Description of SETTING: Houses all directions as it is located right in town. 	
Recorded By	Date Recorded 7/5/2019

(First Name & Last Name)

NDCRS ARCHITECTURAL SITE FORM PAGE 5—SITE DESCRIPTION

UP	DATE
----	------


Field Code	Like a	Fish	Hook	School	_
------------	--------	------	------	--------	---

SITS# 32 MN	668
-------------	-----

6. Summary of ALL Site Features & Evaluation of Significance:

7. References/Comments: Kathy Wilner 366 43rd Ave SE Bowdon ND 58418

Recorded By Kathy Wilner	Date Recorded 7/5/2019	
	(First Name & Last Name)	(mm/dd/year)



West Side

Like a Fish Hook School


6/26/2019

Kathy Wilner

MN







North Side


Like a Fish Hook School

6/26/2019

Kathy Wilner

MN







Imagery ©2019 Google, Map data ©2019 100 ft

Feature