NDCRS ARCHITECTURAL FORM PAGE 1

Field Code Purcell Township School	SITS# 32 MN	1602
Map Quad Sikes Dan	Site Name Purcell Township	School
Map Quad	Site Name	
LTL T154 N., R92 W., Sec24 LTL TN., RW., Sec	QQQ of the QQ of the Q	Subsection 1 = N½
LTL TN., RW., Sec	_ QQQ of the QQ of the Q	2 = E½
LTL TN., RW., Sec		3 = 5½
NAD <u>1983</u> UTM <u>5335440</u>	Zone 13N	4 = W½
NAD <u>1983</u> UTM 690364	20110	5 = NE ¼ 6 = SE¼
		$7 = SW\frac{1}{4}$
City:	x	8 = NW¼
Street Number:		
Street Name: 50th St NW		
Urban Legal Description:		
Total Number of Architectural Features:	1	
Fieldwork Date: 8/22/2020		
Reconnaissance Survey	Intensive Survey	
Project & Principal Investigator: Kathy Wilner 366 43rd Ave SE Bowdon ND 58418		
Contracting Firm or Agency Completing the F	Form:	
Additional Information:		
SHSND USE Component Study Unit Component Component	Verified Site CR Type	2
Recorded By: Kathy Wilner and Hu	inter Andes Date Recorded: 8/2	5/2020

NDCRS ARCHITECTURAL FORM PAGE 2 – Feature Data

Field Code Purcel	l Township School	SITS# 32	<u>MN</u>
Complete one Page	2 for <i>each</i> architectural feature a		
Architectural Feature	#		
Construction Date			
Feature Date <u>1900</u>)-1915		
Structural System	Wood Frame		
	nicity		
	nool; Church school		
	n		
Primary Exterior	lood, Horizontal Siding		
Condition Good			
Plan Shape Recta			
	inder blocks at the front	Stories 1	
	•		
WindowDouble hun			
Dating Method(s)			
	ation		
	n Recommendation(s) (Check al	I that apply):	
Individual non	nination o a potential district		
No nominatio	•		
	bute to a district		
	ict—feature would be a contributin	a element if other proper	ties constitute a district
	nination potential	g clement if other proper	nos constitute a district
	f a historic site or landscape		
Moved (speci site, orientation	fy all applicable choices)—a) reloc		storic period; b) recreates original ntext with neighboring structures; d
Historical ass	ociations require further investigati	on	
Recorded By:	Kathy Wilner and Hunter Ande	es Date Recorded	g: 8/25/2020

NDCRS ARCHITECTURAL FORM PAGE 3 – Feature Data

Field Code Purcell Township School	SITS# 32 MN
Complete one Page 3 for each architectural feature at the site.	

1. Feature Description, Integrity, Eligibility:

The feature is a one room prairie school situated on the dirt with a few cinder blocks at the south end to get the building level. The gable roof has asphalt shingles with many missing. There is a red brick chimney at the north end of the roof peak. The soffits are closed.


A rake board begins the siding under the eaves on all sides of the school. The rest of the siding is 6 inch wood lap with 4 inch vertical wood corner trim. A 5 panel wood door leads directly into the school from broken wood steps. There are three double hung, two over two, windows on both the east and west walls. Most of the glass remains. Decorative cornices top all of the windows. On the exterior of the windows there are shutters to either side that could be closed to protect the glass. The walls are covered with horizontal beadborad with vertical beadboard wainscot at the lower 1/3. The ceiling is also finished with beadboard and some of that is starting fall in. The floor is tile over hard wood. There is two small rooms at the northeast corner of the school room, could have been bathrooms or perhaps voting booths. They walls do not go all the way up to the ceiling and I don't see doors so likely not bathrooms. There is one small blackboard on the west part of the south wall. Wiring at the north side of the school along with light fixtures inside indicate electricity.

2. Owner's Contact Information: Janice Anderson 5054 84th Ave NW Stanley ND 58784

Recorded By:	Kathy Wilner and Hunter Andes	Date Recorded: 8/25/2020
--------------	-------------------------------	--------------------------

NDCRS ARCHITECTURAL FORM PAGE 4 – Site Description

Field Code Purcell Township School	SITS# 32 MN
3. Site Area (ft²):	
trees all around. Looking to the south buttes. Reaching this school is going	tion. It is on the south side of a large hill/butte with there is a farm in the distance as well as more west on 50th St NW from Highway 8. Drive west 4 ght. The school sits right on the east edge of the
5. Summary of ALL Site Features and Evaluati	ion of Significance:
6. References/Comments:	
Recorded By: Kathy Wilner and Hunt	er Andes Date Recorded: 8/25/2020



Northeast corner


Purcell Township School

8/22/2020

Kathy Wilner


MN

Northwest corner





South Side



Overview of the site from the road south of the school.



Imagery ©2020 CNES / Airbus, Maxar Technologies, USDA Farm Service Agency, Map data 200 ft ©2020