## NDCRS ARCHITECTURAL SITE FORM

Field Code Huff School	SITS# 32 MO 15/8
STILE HALKITICA ATIVAKI	
Map Quad Sugarloaf Butte	Site Name Huff School
Map Quad	_ Site Name
LTL TWP 137 R 80 SEC	36 QQQ 5 QQ 7 Q 5
	QQQ QQ Q
LTLTWP R SEC _	QQQ QQ Q
NAD 1983 LITM 5167061 N	ZONE 14N Subsection:
NAD 1983, UTM 5167061 N NAD 1983, UTM 368572 E	Subsection: 1 = N½
	2 = E½
City: Huff	3 = 51/2
Street Number:	4 = W½ 5 = NE¼
	6 = SE¼
Street Name: Hwy 1806 & Ct Rd 80	7 = SW1/4
Urban Legal Description:	8 = NW¼
SITE DATA	
Total # Architectural Features: 1	]
	7
Fieldwork Date: 6/14/2018	
Reconnaissance Survey Intens	ive Survey
Project & Principal Investigator: Country Schoolhouse Project	
Report Title & Author(s):	
Contracting firm or Agency completing the form	¥-
Additional Information:	
Additional information:	
SHSND USE	
Area of Significance 2 Ecozone 19	Verified Site $\perp$ CR Type $2$
Area of Significance Ecozone	verified offe OK Type
Area of Significance Ecozone	
Recorded By Kathy Wilner	Data Bassalad 1/21/2019
(First Name & Last Name)	Date Recorded (mm/dd/year)
A man	(minute y y y y

Instructions to complete a digital version of this form: (1) Download a copy; (2) Open the saved blank copy; (3) Fill out the form; (4) Use the Save As command to rename the form appropriately, and save; (5) **Print** and submit to SHSND.

## NDCRS ARCHITECTURAL SITE FORM PAGE 2—Feature Data

Field Code Huff School		SITS# 32 MO
	each architectural feature a	nt the site.
Architectural Feature # 1		
Construction Date	Feature Type X 9	Condition 6
Feature Date 3	Context ▼ 7	Plan Shape 5
Structural System 25	Primary Exterior 26	Style Other Style
Original Owner's Ethnicity———	Secondary Exterior N/A	_ Architect/Builder
Other Information:		
Poured concrete		Stories 1
Roof/Comice Hip		
Mindow 1 Multipane with glass, a	Il others covered	
Dating Method(s): Estimate		
Individual nomination	district	
No nomination potential		
Will not contribute to a dis	strict	
Potential district—feature	would be a contributing element it	f other properties constitute a district
Thematic nomination pote	ential	
Component of a historic s	site or landscape	
recreates original site, ori	able choices)—a) relocation occur entation, landscape, & spatial rela es; d) relocation has damaged elig	itionships; c) compatible in context
Historical associations rec	quire further investigation	
Kathy Wilner		1/21/2019
Recorded By (First Name & Lort N		ate Recorded // // // // // // // // // // // // //

Instructions to complete a digital version of this form: (1) Download a copy; (2) Open the saved blank copy; (3) Fill out the form; (4) Use the Save As command to rename the form appropriately, and save; (5) *Print* and submit to SHSND.

## NDCRS ARCHITECTURAL SITE FORM PAGE 3—Feature Data

PAGE 3—Feature Data	Annual Company
Field Code Huff School SITS	S# 32 MO

#### Complete a Page 3 for each feature.

1. Feature Description, Integrity, Eligibility:

The feature is a one room prairie school on a poured concrete foundation. The hip roof of the school is covered with asphalt shingles as is the roof of the cupola. The cupola is entirely enclosed with wood and more asphalt shingles finish the bottom 1/3. There is a flag pole at the peak of the cupola. On the north slope of the roof of the school there is a metal stove pipe. The soffits are closed. The building measures 32 feet north to south and 24 feet east to west.

A wide trim board runs under the eaves on all four side of the school. The siding is 6 inch lap with 6 inch corner trim. At the bottom of the siding there is a skirting board with water table. A simple wood door leads into the entry. To either side of the door are two boarded up window openings, the one to the left is covered up both inside and out. To the right there is a multipane, double hung window with glass seen from inside the entry. Several windows used to be on the east side and all are covered both inside and out. On the north end of the school there is another covered window opening toward the east side of the school and a large, multipane double hung window with glass closer to the west side. This window was uncovered and shed light inside the school. One more small opening on the south end of the west wall is a fuel door.

The interior of the entry is closest to the original as it has lathe and plaster on the walls and wainscot the lower 1/3 of the wall. There is a 5 panel wood door leading into the main room of the school. The ceiling in the entry is failing and insulation can be seen where the wall board has fallen away. Inside the main room of the school the walls are a mixture of wallboard and lathe and plaster. The ceiling in the big room is also lathe and plaster. The building was used as a ski rental building for a few years before closing the doors. The floor throughout is tongue and groove hardwood. There is a plate rail a foot down from the ceiling in the big room. The west wall shows where the blackboard was and another blackboard still hangs on the south wall of the main room. The fuel room was opened up for storage. There are light fixtures in the ceiling to indicate electricity.

Recorded By Kathy Wilner	Date Recorded 1/21/2019
(First Name & Last Name)	(mm/dd/year)

## NDCRS ARCHITECTURAL SITE FORM PAGE 4—SITE DESCRIPTION


Field Code Huff School	SITS# 32 MO
Complete one Page 4 for the entire si	te.
Owner's Contact Information:     United States of America	
그는 경기가 가지 않는데 하면 하면 하면 하면 되었다. 그렇지 않는데 하면 하는데	o to two and 1/2 miles to find County Road 80 on the west bes to Huff Hills Ski area. The school is at the corner of
4. Site Area (ft²):	
<ol> <li>Description of SETTING:         The school sits on a small rise with a farm just and northwest. West it gets quite hilly. Very     </li> </ol>	st to the south. There are farm fields to the east, northeast close to the Missouri River.
Kathy Wilner	1/21/2019
Recorded By (First Name & Last Name)	Date Recorded (mm/dd/year)

# NDCRS ARCHITECTURAL SITE FORM PAGE 5—SITE DESCRIPTION

Field Code Huff School	SITS# 32 MO
6. Summary of ALL Site Features & Evaluate	tion of Significance:

7. References/Comments: Kathy Wilner 366 43rd Ave SE Bowdon ND 58418

Recorded By Kathy Wilner	Kathy Wilner	Date Recorded	1/21/2019
Recorded by	(First Name & Last Name)	Date Recorded	(mm/dd/year)





North Side

Huff School West Side 6/14/2018

Kathy Wilner

MO






**South Side** 

Huff School
6/14/2018
Kathy Wilner
MO

East Side





**Huff School** 

6/14/2018

Kathy Wilner

MO



Imagery ©2019 Google, Map data ©2019 Google

500 ft