(mm/dd/year)

#### NDCRS ARCHITECTURAL SITE FORM PAGE 1

SITS# 32 MT SITE IDENTIFICATION Site Name long township Field Code Iowa Township School #1 Site Name \_\_\_\_ Map Quad <u>Coldwater</u> Map Quad LTL \_\_ TWP \_\_130\_\_ R \_\_ SEC \_\_\_11\_\_ aga <u>7</u> LTL \_\_ TWP \_\_\_\_ R\_ SEC \_\_\_\_\_ QQQ \_ QQ\_ LTL \_\_ TWP \_ SEC \_\_\_\_\_ QQQ\_ QQ\_ LTL \_\_\_ TWP \_ SEC \_ QQQ \_ UTM \_\_\_\_\_ ZONE\_ Subsection: UTM \_\_\_\_\_E NAD 1927 \_\_\_ NAD 1983 \_\_\_  $1 = N\frac{1}{2}$  $2 = E\frac{1}{2}$ City:  $3 = 5\frac{1}{2}$  $4 = W\frac{1}{2}$ Street Number:  $5 = NE\frac{1}{4}$  $6 = SE\frac{1}{4}$ Street Name: 58th Ave SE  $7 = SW\frac{1}{4}$  $8 = NW\frac{1}{4}$ Urban Legal Description: SITE DATA Total # Architectural Features: \_\_\_\_\_1 Fieldwork Date: \_\_\_\_\_ 8/12/2016 Reconnaissance Survey \_\_\_\_\_ Intensive Survey \_\_\_\_ Project Title & Supervisor: Country Schoolhouse Project Report Title & Author(s): Additional Information: \_\_\_\_\_ SHSND USE Area of Significance \_ Verified Site -Ecozone Area of Significance \_\_\_\_\_ Ecozone -Non-Site \_ Area of Significance \_ \_\_\_\_ Date Recorded\_ Kathy Wilner Recorded By\_

Instructions to complete a digital version of this form: (1) Download a copy to your hard drive; (2) Open the saved blank copy; (3) Fill out the form; (4) Use the Save As command to rename the form appropriately and save; (5) *Print* and submit to SHSND.

(First Name & Last Name)

## NDCRS ARCHITECTURAL SITE FORM PAGE 2—Feature Data

field Code lowa rownship School #1		SITS# 32.	SITS# 32 <u>IVI I</u>	
Complete one Page 2 <u>for e</u>	each architectural feature a	at the site.		
Architectural Feature #1				
Construction Date	Feature Type9	Condition 4		
Feature Date 2	Context 7	Plan Shape	5	
Structural System <u>25</u>	Primary Exterior <u>26</u>	Style Other S	Style	
Original Owner's Ethnicity	Secondary Exterior	Architect/Bu	ilder	
Other Information:				
Foundation Concrete		Stories1		
Roof/Cornice <u>Hip</u>				
Window Double hung, most close	d openings, two farming and some	e glass		
Dating Method(s): Estimate				
<ul><li>Individual nomination</li><li>Contributes to a potential</li><li>No nomination potential</li><li>Will not contribute to a dis</li></ul>	strict would be a contributing element it		constitute a district	
——Component of a historic s	ite or landscape	¥		
recreates original site, original	able choices)—a) relocation occur entation, landscape, & spatial rela es; d) relocation has damaged elig quire further investigation	tionships; c) comp		
Recorded ByK		ate Recorded	1/22/2017 (mm/dd/year)	

Instructions to complete a digital version of this form: (1) Download a copy to your hard drive; (2) Open the saved blank copy; (3) Fill out the form; (4) Use the Save As command to rename the form appropriately and save; (5) Print and submit to SHSND.

### NDCRS ARCHITECTURAL SITE FORM PAGE 3—Feature Data

Field	Code Iowa Township School #1	SITS# 32_	MT
1010	0000		

#### Complete a Page 3 for each feature.

#### 1. Feature Description, Integrity, Eligibility:

The feature is a one room prairie school on a concrete foundation. The hip roof has very few wood shakes on the roof planking and the planking is also quite compromised. The soffits are open and there is no chimney. The building measures 28 feet north to south and 18 feet east to west.

Wide trim boards runs under the soffits on all four sides. The remainder of the siding is 6 inch wood lap with metal corner caps. Near the lower part of the siding there is a wide trim board with water table. On the north wall of the school there is a fuel door. There is an entry without a door, reached by a concrete pad. There are coat rooms to either side of the entry foyer. One double hung, two over two, window is in each coat room, the west window is covered and has glass, the east window is uncovered and has some framing and glass. The window openings in the main body of the school are all covered with particle board and there is no glass or framing. The walls are partially covered with lathe and plaster. The ceiling only has lathe remaining and the daylight shines through. The building was used for grain storage. The floor is tongue and groove hardwood, in bad shape. There are no blackboards but the north wall shows where it was. No wainscot or electricity.

Recorded By	Kathy Wilner	Date Recorded	1/22/2017	
(First Name & Last Name)			(mm/dd/year)	

# NDCRS ARCHITECTURAL SITE FORM PAGE 4—SITE DESCRIPTION

SITS# 32_	MT
left and drive north 3 1/2 m	niles to see the
south and sloughs to the so	utheast as well as
Date Recorded	1/22/2017 (mm/dd/year)
	n left and drive north 3 1/2 m

Instructions to complete a digital version of this form: (1) Download a copy to your hard drive; (2) Open the saved blank copy; (3) Fill out the form; (4) Use the Save As command to rename the form appropriately and save; (5) *Print* and submit to SHSND.

# NDCRS ARCHITECTURAL SITE FORM PAGE 5—SITE DESCRIPTION

Field Code lowa Township	School #1	SITS# 32_	MT	
6. Summary of ALL Site Features & Evaluation of Significance:				
7. References/Comments:				
Kathy Wilner 366 43rd Ave SE				
Bowdon ND 58418				
Recorded By	Kathy Wilner	Date Recorded	1/22/2017	
(First Name & I	ast Name)		(mm/dd/year)	

Instructions to complete a digital version of this form: (1) Download a copy to your hard drive; (2) Open the saved blank copy; (3) Fill out the form; (4) Use the Save As command to rename the form appropriately and save; (5) *Print* and submit to SHSND.



East Side

Iowa Township School #1


8/12/2016

Kathy Wilner

MT

North Side






South Side

Iowa Township School #1 8/12/2016 Kathy Wilner MT

### West Side



#### bing maps

Notes


Iowa Township School #1

8/12/2016

Kathy Wilner

MT





Feature