NDCRS ARCHITECTURAL SITE FORM PAGE 1

SITE IDENTIFICATION Field Code Springbrook School #2 Site Name Map Quad Center Map Quad SEC __15__ QQQ 5 LTL __ TWP ____ QQ 6 LTL__ TWP____ R QQQ _ SEC ___ QQ. LTL __ TWP ___ SEC . QQQ. QQ. LTL __ TWP_ SEC. QQQ_ UTM ______5220466 ZONE 14N Subsection: 325449 UTM _____ NAD 1927 ___ NAD 1983 _ $1 = N\frac{1}{2}$ $2 = E\frac{1}{2}$ City: Center $3 = 5\frac{1}{2}$ $4 = W\frac{1}{2}$ Street Number: 5 = NE1/4 6 = SE1/4 Street Name: Lakota Ave S 7 = SW1/4 8 = NW1/4 Urban Legal Description: SITE DATA Total # Architectural Features: _____1 Fieldwork Date: ____ 4/13/2016 Reconnaissance Survey Intensive Survey ____ Project Title & Supervisor: Country Schoolhouse Project Report Title & Author(s): Additional Information: SHSND USE Area of Significance Verified Site ... Area of Significance __ Area of Significance

Instructions to complete a digital version of this form: (1) Download a copy to your hard drive; (2) Open the saved blank copy; (3) Fill out the form; (4) Use the Save As command to rename the form appropriately and save; (5) Print and submit to SHSND.

Date Recorded_

(mm/dd/year)

Kathy Wilner

(First Name & Last Name)

Recorded By_

NDCRS ARCHITECTURAL SITE FORM PAGE 2—Feature Data

Field Code Springbrook School #2	Zana di santa di sant	SITS# 32_	OL
Complete one Page 2 <u>for ea</u>	ch architectural feature	at the site.	
Architectural Feature #1			
Construction Date 1910	Feature Type9	Condition 6	to the beautiful and the second second
Feature Date 3	Context 7	Plan Shape	5
Structural System 25	Primary Exterior <u>26</u>	Style Other S	tyle
Original Owner's Ethnicity	Secondary Exterior	_ Architect/Buil	lder
Other Information:			
Foundation Concrete		Stories 1	
Roof/Cornice Gable			name.
Window Double hung, two over two,			
Dating Method(s): School history			
Dating Method(s):			
Feature Preservation Recomm	endation(s) (Check all tha	t apply):	
Individual nomination			
Contributes to a potential di	strict		
No nomination potential			
—Will not contribute to a distri	ct		
Potential district—feature we	ould be a contributing element	if other properties c	onstitute a district
Thematic nomination potent	ial		
—Component of a historic site	or landscape		
recreates original site, orien	e choices)—a) relocation occui tation, landscape, & spatial rela d) relocation has damaged eliq	ationships; c) compa	
Historical associations requi	re further investigation		
Recorded By Kat (First Name & Last Nan		ate Recorded	1/24/2017 (mm/dd/year)

Instructions to complete a digital version of this form: (1) Download a copy to your hard drive; (2) Open the saved blank copy; (3) Fill out the form; (4) Use the Save As command to rename the form appropriately and save; (5) *Print* and submit to SHSND.

NDCRS ARCHITECTURAL SITE FORM PAGE 3—Feature Data

Field Code Springbrook School #2	SITS# 32 OL
----------------------------------	-------------

Complete a Page 3 for each feature.

1. Feature Description, Integrity, Eligibility:

The feature is a one room prairie school on concrete foundation. This school was moved to this location for historical preservation. The gable roof of the school is covered with shingles that look like shakes. There is metal capping at the peak with finials. No chimney remains. The bulding measures 28 feet north to south and 20 feet east to west. The soffits are open.

There is a wide trim board running under the soffits on the peak ends of the school. The remainder of the siding is 6 inch wood lap with 4 inch wood corner trim, nicely painted. The is a 5 panel wood door at the top of a wooden porch with two steps. Wood railings are to either side. A closed in area above the door looks to have been a transom. There is a small entry with space to either side for coat room. One side has books. The school room itself has tongue and groove hardwood flooring. The walls and ceiling are wall board with beadboard wainscot on all the walls. On the north wall of the school room there is a 5 panel wood door and a filled in window and this has been sided over. There are 5 double hung, two over two, windows on the west wall. Shade pull from the top and there are half curtains on the bottom. Blackboards are on the south half of the east wall and the east half of the south wall. Light fixtures would suggest electricity. The school has student desks, teachers desk, maps, water coolers, a pot belly stove and many other items common to a one room school.

School history says this school was built in 1910 and it continued to operate until the spring of 1967.

Recorded By(Fire	Kathy \	Wilner	Date Recorded	1/24/2017
	(First Name & Last Name)			(mm/dd/year)

NDCRS ARCHITECTURAL SITE FORM PAGE 4—SITE DESCRIPTION

Field Code Springbrook School #2		SITS# 32_C	DL
Complete one Page 4 for the	entire <i>site</i> .		
2. Owner's Contact Information:			
Oliver County Historical Society			
PO Box 344 Center ND 58530			
Center ND 30330			
3. Access (to rural areas):			
In town, 3/4 bloc south of Main Street	et on Lakota Ave S.		
4. Site Area (ft²):			
5. Description of SETTING :			
There is courthouse to the northeast	t, grass and trees east, more	trees south and buildir	igs to the west.
	ny Wilner	Date Recorded	1/24/2017
(First Name & Last Name	9)	Anna de Carlos d	(mm/dd/year)

NDCRS ARCHITECTURAL SITE FORM PAGE 5—SITE DESCRIPTION

Field Code Springbrook S	School #2	SITS# 32_	OL	
6. Summary of ALL Site Features & Evaluation of Significance:				
7. References/Comments:				
Kathy Wilner 366 43rd Ave SE				
Bowdon ND 58418				
Recorded By(First Name &	Kathy Wilner Last Name)	Date Recorded	1/24/2017 (mm/dd/year)	

Instructions to complete a digital version of this form: (1) Download a copy to your hard drive; (2) Open the saved blank copy; (3) Fill out the form; (4) Use the Save As command to rename the form appropriately and save; (5) Print and submit to SHSND.



South Side

Springbrook School #2


4/13/2016

Kathy Wilner

OL

East Side






West Side

Springbrook School #2 4/13/2016 Kathy Wilner

 OL

North Side



bing maps

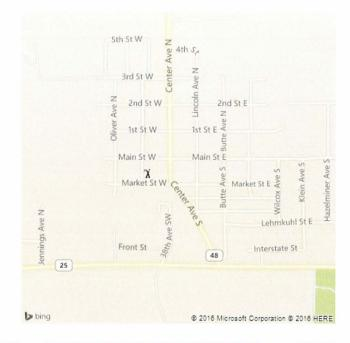
Notes

Springbrook School #2

4/13/2016

Kathy Wilner

OL





feature