NDCRS ARCHITECTURAL FORM PAGE 1

| Field Code Moore Township School | SITS# 32 RM | 458 |
|---|--|--|
| Map Quad Buttzville Map Quad | Site Name Moore Township Sch | |
| LTL T | QQQ 5 of the QQ 8 of the Q 5 QQQ of the QQ of the Q QQQ of the QQ of the Q | Subsection 1 = N½ 2 = E½ 3 = S½ 4 = W½ |
| NAD1983 | _ | 5 = NE¼ 6 = SE¼ 7 = SW¼ 8 = NW½ |
| Street Name:58th St SE Urban Legal Description: | | |
| Total Number of Architectural Features: | | |
| Fieldwork Date: 7/20/2020 | | |
| Reconnaissance Survey | Intensive Survey | |
| Project & Principal Investigator: Country School House Project Kathy Wilner 366 43rd Ave SE Bowdon ND 58418 | | |
| Contracting Firm or Agency Completing the F | orm: | |
| Additional Information: | | |
| SHSND USE Component Study Unit15 Component | Verified Site CR Type _ | 2 |
| Recorded By: Kathy Wilne | Date Recorded: 8 | /8/2020 |

NDCRS ARCHITECTURAL FORM PAGE 2 – Feature Data

| Field Code Moore To | wnship School | SITS# 32 <u> </u> | <u></u> |
|--------------------------|------------------------------------|----------------------------------|--|
| Complete one Page 2 fo | or <i>each</i> architectural featu | re at the site. | |
| Architectural Feature #_ | 1 | | |
| Construction Date | 1884 | | |
| Feature Date1880-19 | 900 | | |
| Structural SystemWo | ood Frame | | |
| | у | | |
| | | | |
| | | | |
| | d, Horizontal Siding | | |
| | u, rionzonai omity | | |
| ConditionExcellent | | | |
| | | | |
| Plan Shape Rectang | | | |
| | | | |
| | | | |
| | ock and wooden form | Stories1 | |
| Roof/Cornice Gable | | | |
| Window Double hung, g | lass | | |
| Dating Method(s)School | ool records | | |
| | | | |
| Feature Preservation R | ecommendation(s) (Checl | k all that apply): | |
| Individual nomina | ation | | |
| Contributes to a | potential district | | |
| No nomination po | otential | | |
| Will not contribute | e to a district | | |
| | | uting element if other propertie | es constitute a district |
| Thematic nomina | | | |
| _ | historic site or landscape | | |
| | landscape, and spatial relati | | oric period; b) recreates original ext with neighboring structures; d) |
| Historical associa | ations require further investi | gation | |
| Recorded By: | Kathy Wilner | Date Recorded: | 8/8/2020 |

NDCRS ARCHITECTURAL FORM PAGE 3 – Feature Data

| Field Code | Moore Township School | SITS# 32 RM |
|------------|--|-------------|
| | `````````````````````````````````````` | |

Complete one Page 3 for each architectural feature at the site.

1. Feature Description, Integrity, Eligibility:

The feature is a one room prairie school sitting on a foundation of concrete block and wooden form. The school was used for a granary previous to being moved to this location when the building was completely renovated. The roof is covered with metal sheeting. The chimney is gone. Soffits are closed. The building measures 29 feet east to west and 16 feet north to south.

A rake board begins the siding at the peak end of the school. The remaining siding is 6 inch wood lap with 6 inch wood corner trim. The east wall is starting to bow out a bit and the owner is looking to get that repaired. There are three double hung windows on the south side and 4 on the north. All the windows were replaced after use as a granary. All glass is intact and there are shades on the windows. The walls through out the school are covered with beadboard. The floor is hard wood. The entry door is a three panel wood door with a window at the top. The entry/coat room has one window on the north side. There is electricity in the school today. A blackboard, which runs long the east wall, is not original to the school. The interior of the school is decorated in the manner of the early one room school with desks, books, teachers desk, wash room, stove and much more.


According to records acquired by the owner the school opened in 1884 and closed in 1912.

2. Owner's Contact Information: Kathy Torbenson 12866 58th St SE Enderlin ND 58027

| orded: 8/8/2020 |
|-----------------|
| , |

NDCRS ARCHITECTURAL FORM PAGE 4 – Site Description

| Field Code Moore Township | School | SITS# 32 | RM |
|---|--|--|---|
| 3. Site Area (ft²): | | | |
| 4. Description of Access and S This school is located in northwest, farm buildings this location you drive so St SE. Turn right (west) road. There is also a far | a farm yard, moved s to the west and sou outh of Highway 46, w and drive about 2 1/ | ithwest and farm fields west of Enderlin, on Hig 3 miles to see the farm | all around. To reach hway 32 4 miles to 58th |
| 5. Summary of ALL Site Featu | res and Evaluation of S | ignificance: | |
| | | | |
| | | | |
| | | | |
| | | | |
| | | | |
| | | | |
| | | | |
| | | | |
| | | | |
| 6. References/Comments: | | | |
| | | | |
| | | | |
| Recorded By: | Kathy Wilner | Date Recorded | 8/8/2020 |




West Side

Moore Township School 7/20/2020

Kathy Wilner RM

North Side





East Side


Moore Township School

7/20/2020

Kathy Wilner

RM

South Side





Imagery ©2020 Google, Imagery ©2020 Maxar Technologies, USDA Farm Service Agency, Map data ©2020

Feature

200 ft