#### NDCRS ARCHITECTURAL FORM PAGE 1

	PAGET	1
Field Code Rock Lake Township School	<b>SITS# 32</b> <sup>TO</sup>	64
Map Quad Rock Lake	Site Name Rock Lake Township S	School
Map Quad	Site Name	
LTL T N., R 66 W., Sec 4 QQQ	4 of the QQ <u>6</u> of the Q <u>7</u>	Subsection
LTL TN., RW., Sec QQQ	of the QQ of the Q	1 = N½
LTL TN., RW., Sec QQQ	of the QQ of the Q	2 = E½
LTL TN., RW., Sec QQQ	of the <b>QQ</b> of the <b>Q</b>	3 = S½
NAD 1082 LITM 5410655 Zon	0 14N	4 = W½
NAD <u>1983</u> UTM <u>5410655</u> Zone NAD <u>1983</u> UTM <u>487717</u>	5 <u>14N</u>	5 = NE¼
		6 = SE¼ 7 = SW¼
City:		7 = 5VV/4 8 = NW/4
Street Number:		
Street Name:99th St NE		
Urban Legal Description:		
Total Number of Architectural Features:1		
Fieldwork Date:8/10/2020		
Reconnaissance Survey V Inten		
Reconnaissance Survey Inten	sive Survey	
Project & Principal Investigator:		
Country School House Project		
Kathy Wilner		
366 43rd Ave SE Bowdon ND 58418		
Contracting Firm or Agency Completing the Form:		
Additional Information:		
SHSND USE		0
Component 2 Study Unit 7 V	erified Site CR Type	2
Component		
Component		
Described Device Kothy Milnor	D ( D )	2/2020
Recorded By: Kathy Wilner	Date Recorded: 8/13	512020

Form instructions: (1) Download; (2) Save A Copy; (3) Submit a paper copy of the form to the SHSND and upload the PDF version of the form and corresponding GIS shapefiles to the ND SHPO-run FTP site.

Recorded By: \_\_\_

#### NDCRS ARCHITECTURAL FORM PAGE 2 – Feature Data

Field Code Rock Lake Township	SITS# 32 TO
Complete one Page 2 for each architectural feature at the site.	
Architectural Feature #	
Construction Date	
Feature Date <u>1880-1900</u>	
Structural System Wood Frame	
Original Owner's Ethnicity	
Feature Type <u>9 - School; Church school</u>	
Context Education	
Primary Exterior Wood, Horizontal Siding	
Secondary Exterior	
Condition Fair	
Plan Shape <u>Rectangular</u>	
Style Other Style	
Architect/Builder	
	<u> </u>
Roof/CorniceGable	
Window Double hung, covered, little glass	
Dating Method(s)Estimate	
Miscellaneous Information	
Feature Preservation Recommendation(s) (Check all that apply):	:
Individual nomination	
Contributes to a potential district	
No nomination potential	
Will not contribute to a district	
Potential district—feature would be a contributing element if c	other properties constitute a district
Thematic nomination potential	
Component of a historic site or landscape	
Moved (specify all applicable choices)—a) relocation occurred site, orientation, landscape, and spatial relationships; c) comp relocation has damaged eligibility	
Historical associations require further investigation	

Kathy Wilner

#### NDCRS ARCHITECTURAL FORM PAGE 3 – Feature Data

### Field Code Rock Lake Township

SITS# 32 TO

Complete one Page 3 for each architectural feature at the site.

1. Feature Description, Integrity, Eligibility:

This feature is a one room pairie school on a poured concrete foundation. The gable roof of this building has wood shakes for cover and many are missing. There are remnants of metal capping along the roof peak and what looks to be the flag pole leans off to the east at the south end of the roof peak. There is a cement chimney located about the middle of the building at the roof peak. The soffits are closed.

A rake board leads to 6 inch wood lap siding with 4 inch wood corner trim. No paint remains on the building. There is an entry door opening with a covered transom opening above it. Stepping into the entry the walls and ceiling are all covered with beadboard. There are three 5 panel wood doors leading into side rooms off the central hall way. Another door opening straight ahead leads into the school itself. That door is leaning against the wall inside the large room. The small room off the entry to the east has a fuel door on the wall in it and it not finished inside except for the north wall. Seams on the outside of the school show where this entry part of the school was added at a later time. The north wall of the fuel storage area is wood lap on what was likely the exterior south wall of the school. The entry area has two small rooms off to the left, each one has a covered window opening. The main room of the school has two double hung windows on the west side, both covered. The walls are covered with grooved wall board while the ceiling has rectangular tiles. There are remnants of light fixtures evidencing electricity at some point. The floor is narrow hard wood boards. There is a black board across the entire width of the school on the north wall as well as another larger board on the north 1/3 of the east wall. More blackboards may have been removed as the outline is present on the east wall.

2. Owner's Contact Information: Grace Peterson Rock Lake ND 58365

Recorded By: \_\_\_\_\_

Kathy Wilner

Date Recorded: 8/13/2020

### NDCRS ARCHITECTURAL FORM PAGE 4 – Site Description

# Field Code Rock Lake Township School

SITS# 32 TO

3. Site Area (ft<sup>2</sup>):

4. Description of Access and Site Setting:

This building is in a rural setting with farmland all directions. There is an abandoned farm site to the northeast. Driving to this school by heading north out of Rock Lake ND on 67th Ave NE. Go north about 4 miles to 99th St NE. Turn right and go east about 3 1/4 miles to see the school on the north side of the road.

5. Summary of ALL Site Features and Evaluation of Significance:


6. References/Comments: Information and pictures shrared by Lorie Yocum.

## Recorded By:

Kathy Wilner

Date Recorded: 8/13/2020


Form instructions: (1) Download; (2) Save A Copy; (3) Submit a paper copy of the form to the SHSND and upload the PDF version of the form and corresponding GIS shapefiles to the ND SHPO-run FTP site.




North Side

Rock Lake Township School8/10 2020

Kathy Wilner TO



West Side



South Side Rock Lake Township School 8/10/2020 Kathy Wilner

то



East Side

# Google MapsRock Lake Township School8/10/2020Kathy WilnerTO



Imagery ©2020 CNES / Airbus, Maxar Technologies, USDA Farm Service Agency, Map data 200 ft ©2020 Feoture