# NDCRS ARCHITECTURAL SITE FORM PAGE 1

SITS# 32 WE 2/9

	THE RESIDENCE AND ADDRESS.	
	IDENTIFI	
-311	1176.14 115.15	

Field Code	eld Code Myron Thon School		Site Name Site Name	Myron Thon School			
Map Quad Map Quad			Site Name				
LTL TWP LTL TWP LTL TWP LTL TWP	148N R 72 75W R R R	SEC 18 SEC SEC SEC	QQQ 6 QQQ QQQ QQQ	QQ 5 QQ QQ QQ	Q 5 Q Q Q		
UT <b>M</b> UT <b>M</b>		N E	ZONE NAD 1927	NAD 1983	Subsection: 1 = N½		
City: Harvey ND 2 = E½ 3 = S½							
Street Number: 4 = W½ 5 = NE½							
Street Name: 1517-1519 31 <sup>st</sup> Ave NE 6 = SE¼ 7 = SW¼							
Urban Legal Description: 8 = NW¼							

#### SITE DATA

Total # Architectural Features:

Fieldwork Date: 9/22/2010

Reconnaissance Survey √ Intensive Survey

Project Title & Supervisor:

Country Schoolhouse Project

Report Title & Author(s):

Additional Information:

**SHSND USE** 

Area of Significance Z Ecozone Area of Significance Ecozone

Ecozone 18 CR Type 2 Verified Site Non-Site

ECF -2

Recorded By Kathy Wilner (First Name & Last Name)

**Date Recorded** 

9/23/2010 (mm/dd/year)

Instructions to complete a digital version of this form: (1) Download a copy to your hard drive; (2) Open the saved blank copy; (3) Fill out the form; (4) Use the Save As command to rename the form appropriately and save; (5) Print and submit to SHSND.

### NDCRS ARCHITECTURAL SITE FORM PAGE 2—Feature Data

Field Code

Myron Thon School

SITS# 32 WE

### Complete one Page 2 for each architectural feature at the site.

#### **Architectural Feature #**

Construction Date

X

Feature Type 9

Condition

5

**Feature Date** 

**X**2

Context

Plan Shape 5

Structural System

25

Primary Exterior 26

7

Style other style

Original Owner's Ethnicity

Secondary Exterior

Architect/Builder unknown

Other Information:

Foundation

bricks, concrete blocks,

Stories

Roof/Cornice gable

Window one over one, double hung

Dating Method(s): other schools I have recorded

### Feature Preservation Recommendation(s) (Check all that apply):

Individual nomination

Contributes to a potential district

No nomination potential

Will not contribute to a district

Potential district—feature would be a contributing element if other properties constitute a district

Thematic nomination potential

Component of a historic site or landscape

1

Moved (specify all applicable choices)—a) relocation occurred within a historic period; b) recreates original site, orientation, landscape, & spatial relationships; c) compatible in context with neighboring structures; d) relocation has damaged eligibility

Historical associations require further investigation

Recorded By Kathy Wilner (First Name & Last Name)

**Date Recorded** 

9/23/2010 (mm/dd/year)

Instructions to complete a digital version of this form: (1) Download a copy to your hard drive; (2) Open the saved blank copy; (3) Fill out the form; (4) Use the Save As command to rename the form appropriately and save; (5) Print and submit to SHSND.

# NDCRS ARCHITECTURAL SITE FORM PAGE 3—Feature Data

Field Code

Myron Thon School

**SITS# 32** 

WE

### 1. Feature Description, Integrity, Eligibility:

This school building is very tired. It was moved onto the present farm site many years ago and the owner doesn't know when it came or where it came from. It measures about 24' by 10', actual measurement wasn't done because of weeds and debris.

The school building is typical of a small one-room schoolhouse built on the prairie in the late 1800's. The walls are wood sided with wood shake shingles. Some of the shingles are missing showing board lumber underneath for the roofing. There are trim boards where the roof meets the walls and that is in good shape as it is protected by the overhang. Two windows on the north are boarded up while the two on the south are not and the glass is intact. Glass appears to be old as it has waves. There is a window on the north side of the entry that is boarded up. I could see into the entry and the exterior walls of the main body of the school are lap siding like the outside. Perhaps the entry was added at a later time. The entry is about 8' wide and has two doors. The door to the smaller end of the entry might have been access for coal or wood. The entry door could be original.

A look into the interior with a camera poked around the corner of the door shows wood floors and not much else. Looking into one window I could see a division in the middle of the school. At some point someone put up a wall. I was told that it was used for grain storage.

Recorded By Kathy Wilner (First Name & Last Name)

**Date Recorded** 

9/23/2010 (mm/dd/year)

## NDCRS ARCHITECTURAL SITE FORM PAGE 4—SITE DESCRIPTION

Field Code

Myron Thon School

**SITS# 32** 

WE

### Complete one Page 4 for the entire site.

2. Owner's Contact Information:

Myron Thon 804 Birch Ave Harvey ND 58341

3. Access (to rural areas):

Highway 3 north of Hurdsfield to 16<sup>th</sup> St NE or Old Highway 52. Turn right and go east 2 miles. Turn right again and go about ½ mile south. You will see the school on a farm site to your right.

- 4. Site Area (ft2):
- 5. Site Description:

The school sits on a farm site with trees to the north. Some trees around the farm yard and there are two old house on the site. To the west are several grain bins and to the east is a farm field.

Recorded By Kathy Wilner (First Name & Last Name)

**Date Recorded** 

9/23/2010 (mm/dd/year)

## NDCRS ARCHITECTURAL SITE FORM PAGE 5—SITE DESCRIPTION

Field Code

Myron Thon School

**SITS# 32** 

WE

6. Summary of ALL Site Features & Evaluation of Significance:

7. References/Comments:

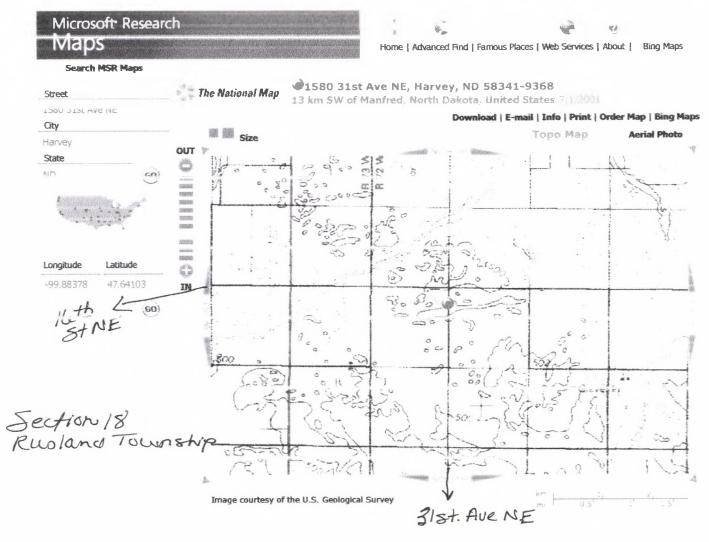
Recorder contact information: Kathy Wilner 366 43<sup>rd</sup> Ave SE Bowdon ND 58418

Recorded By Kathy Wilner (First Name & Last Name)

**Date Recorded** 

9/23/2010 (mm/dd/year)

Instructions to complete a digital version of this form: (1) Download a copy to your hard drive; (2) Open the saved blank copy; (3) Fill out the form; (4) Use the Save As command to rename the form appropriately and save; (5) Print and submit to SHSND.



Source=243325 Running Time 0.00 ms

© 2010 Microsoft Corporation. Terms of Use Privacy Statement Sponsored By XUSGS

Server=TK2TERRAWEB22


9/23/10 10:05 AM


Myron Than School

1 of 1

9/23/2010 Lathy Wilner

WE







3 – Myron Thon School No

North side

9/22/2010

Kathy Wilner

WE

4 – Myron Thon School

East side

9/22/2010

Kathy Wilner

WE

