## NDCRS ARCHITECTURAL SITE FORM

Field Code Crystal Lake Twp School	PAGE 1	S# 32 WE _ /	06
SITE IDENTIFICATION			2012
Map Quad Pony Gulch Map Quad	Site Name Crystal La	ike Township Sch	0012
		1 10 X 1 1 1 1 1 1 1 1 1 1 1 1 1 1 1 1 1	To an arrangement of the second
	C 30 QQQ 6	QQ 5	Q 8
	C QQQ	QQ	Q
	C QQQ		Q
LTL _TWP R SE	c	QQ	Q
NAD 1983, UTM 5273846 N	ZONE 14N		Subsection:
NAD 1983, UTM 423024 E			1 = N½
City:			2 = E½
City:			3 = S½ 4 = W½
Street Number:			5 = NE1/4
Street Name: 25th Ave NE			6 = SE1/4
Street Name.	<del></del>		7 = SW1/4 8 = NW1/4
Urban Legal Description:			0 - NVV/4
SITE DATA			
	_		
Total # <u>Architectural</u> Features: 1			
Fieldwork Date: 9/19/2018			
Reconnaissance Survey Int	ensive Survey		
Project & Principal Investigator: Country Schoolhouse Project			
Report Title & Author(s):			
Contracting firm or Agency completing the	form:		
Additional Information:			
SHSND USE	10	3	3
Area of Significance 2 Ecozone	18 Verified Site	⊥ CR Ty	pe Z
Area of Significance Ecozone		The state of the s	1 3 m 1 ± 3 m
Area of Significance Ecozone		A-2-	
Baserded By Kathy Wilner	D-4	December 1/2:	2/2019
Recorded By	Date	e Recorded "2"	1 - 11 H A

(mm/dd/year)

## NDCRS ARCHITECTURAL SITE FORM PAGE 2—Feature Data

Field Code Crystal Lake Twp School 2	SITS# 32 WE
Complete one Page 2 for each architectural feature at	t the site.
Architectural Feature # 1	
Construction Date Feature Type X 9	Condition 6
Feature Date 2 Context 7	Plan Shape 5
	Style Other Style
Structural System Fillinary Extendit	
Original Owner's Ethnicity———— Secondary Exterior N/A	_ Architect/Builder
Other Information:	
Foundation Concrete block, rocks, timbers	Stories 1
Gable	Jotoffes
Roof/Cornice New, side slider, glass	
Window Estimate	
Dating Method(s):	
Feature Preservation Recommendation(s) (Check all that	apply):
Individual nomination	
Contributes to a potential district	
No nomination potential	
Will not contribute to a district	
Potential district—feature would be a contributing element if	fother properties constitute a district
Thematic nomination potential	
Component of a historic site or landscape	
Moved (specify all applicable choices)—a) relocation occurre	
recreates original site, orientation, landscape, & spatial relat with neighboring structures; d) relocation has damaged eligit	
Historical associations require further investigation	
Kathy Wilner	
Recorded By (First Name & Last Name)	ate Recorded (mm/dd/year)

Instructions to complete a digital version of this form: (1) Download a copy; (2) Open the saved blank copy; (3) Fill out the form; (4) Use the Save As command to rename the form appropriately, and save; (5) **Print** and submit to SHSND.

# NDCRS ARCHITECTURAL SITE FORM PAGE 3—Feature Data

Field Code Crystal Lake Twp School 2	SITS# 32 WE

#### Complete a Page 3 for each feature.

1. Feature Description, Integrity, Eligibility:

The feature is a one room prairie school on a foundation of concrete block, rocks and timbers. It was moved to this location from Pony Gulch Township. The roof is covered with metal sheeting. There is a red brick chimney at the north end of the peak. The building measures 24 feet north to south and 16 feet east to west. The soffits are closed. There is a wood porch at the south end of the building and that goes from the west side of the school to the east. This roof is also finished with metal sheeting.

The siding on this building is all metal sheeting. There are two sliding windows on the west side, two on the north and one more on the east with all glass intact. There is a storm door over a wood door with window on the top half. Blackboards have all been removed. The interior walls are covered with plywood today, flooring is tongue and groove hardwood. The ceiling is open to the roof supports. The building is used for family gatherings and hunting parties.

Recorded By	Kathy Wilner	Date Recorded 1/	22/2019
	(First Name & Last Name)		(mm/dd/year)

## NDCRS ARCHITECTURAL SITE FORM PAGE 4—SITE DESCRIPTION

Field Code	Crystal Lake Twp School 2	SITS# :	32WE
Complete or	ne Page 4 <u>for the entire site</u> .		
Owner's Con Grace Steed 322 9th St W Harvey ND 5	V		
25th Ave NE	iral areas): ray 3 south of Harvey ND at 14th St NE go we: the road splits, go to the left and follow 25th / irm right into the long driveway to the farm site.	Ave NE to the 1st driv	
4. Site Area (ft²	·):		
1 March 2017 1 Mar	of <b>SETTING</b> : g sits on a hill with a wonderful view to the north ne south. Farm fields and pasture all direction		use east and a small
Recorded By	Kathy Wilner	Date Recorded	1/22/2019
necolued by	(First Name & Last Name)	Date Recorded	(mm/dd/year)


### NDCRS ARCHITECTURAL SITE FORM PAGE 5—SITE DESCRIPTION

/E	
32	32WE

6. Summary of ALL Site Features & Evaluation of Significance:

7. References/Comments: Kathy Wilner 366 43rd Ave SE Bowdon ND 58418

Recorded By	Kathy Wilner	Date Recorded	1/22/2019
	(First Name & Last Name)		(mm/dd/year)



South Side

Crystal Lake Township School


9/19/2018

Kathy Wilner

SN

East Side





**West Side** 


Crystal Lake Township School

9/19/2018

Kathy Wilner

SN





1/8/2019 Google Maps



Crystal Lake Township School WE

9/19/2018

**Kathy Wilner** 



Imagery @2019 Google, Map data @2019 Google 500 ft

Feature