

UPDATE

NDCRS ARCHITECTURAL SITE FORM

Field Code Missouri Ridge School #2	SITS# 32 WI 1279	
SITE IDENTIFICATION Map Quad Otter Tail Creek	Site Name Missouri Ridge School #2	
Map Quad	_ Site Name	_
LTLTWP R SEC.]
NAD 1983, UTM 5346229 N NAD 1983, UTM 595750 E	ZONE 13N Subset 1 = N3	1/2
City: Williston	2 = E3 3 = S3	
Street Number:	4 = W 5 = NE	1/2 E1/4
Street Name: 140th Ave NW	6 = SE 7 = SV 8 = NV	N1/4
Urban Legal Description:		1474
SITE DATA		
Total # Architectural Features: 1		
Fieldwork Date: 6/12/2018		
Reconnaissance Survey Intens	sive Survey	
Project & Principal Investigator: Country Schoolhouse Project		
Report Title & Author(s):		
Contracting firm or Agonay completing the form		
Contracting firm or Agency completing the forn	15.	
Additional Information:		
SHSND USE Area of Significance Ecozone	_ Verified Site CR Type	
Area of Significance Ecozone Area of Significance Ecozone		
Recorded By Kathy Wilner	Date Recorded 1/22/2019	
(First Name & Last Name)	Date Recorded(mm/dd/y	/earl

NDCRS ARCHITECTURAL SITE FORM PAGE 2—Feature Data

UPDATE

	chool #2	SITS# 32 WI
Complete one Page 2 for ea	ach architectural feature a	t the site.
Architectural Feature # 1		
Construction Date	Feature Type X 9	Condition 4
eature Date 5	Context 🕱 7	Plan Shape 5
tructural System 25	Primary Exterior 26	Style Other Style
Original Owner's Ethnicity———	Secondary Exterior N/A	Architect/Builder
Other Information:		
oundation Poured concrete basen	nent	Stories 1
Roof/Cornice Hip roof with bell towe	er	
Window openings, no glas	s	
Dating Method(s):		
eature Preservation Recomm	nendation(s) (Check all that	apply):
Teature Preservation RecommIndividual nominationContributes to a potential dNo nomination potential		apply):
Individual nomination Contributes to a potential d	listrict	apply):
Individual nominationContributes to a potential dNo nomination potentialWill not contribute to a distr	istrict	apply): other properties constitute a district
Individual nominationContributes to a potential dNo nomination potentialWill not contribute to a distr	listrict rict vould be a contributing element if	
Individual nominationContributes to a potential dNo nomination potentialWill not contribute to a distriPotential district—feature w	istrict rict vould be a contributing element if	
Individual nominationContributes to a potential dNo nomination potentialWill not contribute to a distrPotential district—feature wThematic nomination potenComponent of a historic site Moved (specify all applicable recreates original site, orier	nict vould be a contributing element if nitial e or landscape	other properties constitute a district ed within a historic period; b) ionships; c) compatible in context
Contributes to a potential d No nomination potential Will not contribute to a distr Potential district—feature w Thematic nomination potent Component of a historic site Moved (specify all applicable recreates original site, orier	rict vould be a contributing element if atial e or landscape ble choices)—a) relocation occurrentation, landscape, & spatial relation; d) relocation has damaged eligi	other properties constitute a district ed within a historic period; b) ionships; c) compatible in context
Individual nominationContributes to a potential dNo nomination potentialWill not contribute to a distrPotential district—feature wThematic nomination potenComponent of a historic site Moved (specify all applicable recreates original site, orien with neighboring structures	nict vould be a contributing element if atial e or landscape ble choices)—a) relocation occurrentation, landscape, & spatial relation; d) relocation has damaged eliginarie further investigation	other properties constitute a district ed within a historic period; b) ionships; c) compatible in context

Instructions to complete a digital version of this form: (1) Download a copy; (2) Open the saved blank copy; (3) Fill out the form; (4) Use the Save As command to rename the form appropriately, and save; (5) **Print** and submit to SHSND.

NDCRS ARCHITECTURAL SITE FORM PAGE 3—Feature Data

UPDATE

Field Code Missouri Ridge School #2

SITS# 32 WI

Complete a Page 3 for each feature.

1. Feature Description, Integrity, Eligibility:

The feature is a one room prairie school on a poured concrete basement. As described previously the hip roof is mostly covered with wood shakes. Metal capping can be seen at the peak and all hips. The bell tower also has wood shakes and it is relatively good shape with no leaning. The soffits are closed. The building measures 36 feet north to south and 20 feet east to west. No chimney remains.

The siding starts with a frieze board all side of the school. Siding is 6 inch wood lap with 6 inch wood corner trim and some of the siding is falling away. No intact window and door openings. The window openings on the west side show some framing and the windows were very large with transom windows at the top. There was an entry inside the door opening. The interior walls have little plaster left on the lathe and the lathe is beginning to break away as well. There is a picture rail near the ceiling. The floor is tongue and groove hardwood. The basement has much debris. No blackboards remains.

Recorded By Kathy Wilner	Kathy Wilner	Date Recorded 1/22/2019
2122012220	(First Name & Last Name)	(mm/dd/year)

NDCRS ARCHITECTURAL SITE FORM PAGE 4—SITE DESCRIPTION

UPDATE

Field Code Missouri Ridge School #2	SITS# 32 WI
Complete one Page 4 for the entire site.	
Owner's Contact Information: Public School District	
3. Access (to rural areas): This school can be reached by traveling north on 140th Drive north of the Highway 85 and Highway 2 bypass of school is about 1/2 mile north of 58th St NW.	
4. Site Area (ft²):	
 Description of SETTING: There is an oil well just to the south of the school. Hilly farm fields to the west. 	y, pasture to the east and north and cultivated
Recorded By Kathy Wilner	Date Recorded 1-22. 2019
(First Name & Last Name)	(mm/dd/year)

NDCRS ARCHITECTURAL SITE FORM PAGE 5—SITE DESCRIPTION

UPDATE


SITS# 32 WI

Field Code Missouri Ridge School #2	
-------------------------------------	--

6. Summary of ALL Site Features & Evaluation of Significance:

7. References/Comments: Kathy Wilner 366 43rd Ave SE Bowdon ND 58418

Recorded By	Kathy Wilner	Date Recorded	1/22/2019
Necolded Dy	(First Name & Last Name)	Date Recorded	(mm/dd/year)



East Side


Missouri Ridge School #2


6/12/2018

Kathy Wilner

WI

North Side





Northwest Corner

Missouri Ridge School #2

6/12/2018

Kathy Wilner

WI

No picture of the south side. Updated pictures only.



Missouri Ridge School #2

6/12/2018

Kathy Wilner

WI



Imagery ©2019 Google, Map data ©2019 Google 1000

1000 ft Feature